Report

Glasgow City Council - Spaces for People

Project Review & Assessment Report



21/07/2021 Project Reference: 65203647 Document Reference: 203647-SWE-ATT-S7-R-D-0001 Revision: [3] Prepared For: Glasgow City Council



Sweco UK Limited Sweco 2nd Floor Quay 2 139 Fountainbridge Edinburgh, EH3 9QG +44 131 550 6300

Status / Revisions

| Rev. | Date | Reason for issue | Prepar | ed | Reviev | ved | Approv | ved |
|------|----------|----------------------|--------|----------|--------|----------|--------|----------|
| [1] | 10.08.21 | Draft - Client Issue | JS | 28.07.21 | AB | 03.08.21 | CF | 05.08.21 |
| [2] | 27.08.21 | Draft - Final | JS | 19.08.21 | AB | 23.08.21 | CF | 26.08.21 |
| [3] | 30.08.21 | Final Issue | AB | 30.08.21 | AB | 30.08.21 | CF | 30.08.21 |

© Sweco 2021. This document is a Sweco confidential document; it may not be reproduced, stored in a retrieval system or transmitted in any form or by any means, electronic, photocopying, recording or otherwise disclosed in whole or in part to any third party without our express prior written consent. It should be used by you and the permitted disclosees for the purpose for which it has been submitted and for no other.



Table of contents

| 1 | Execu | itive Sur | nmary |
|---|------------|-----------|---|
| 2 | | | |
| | 2.1 S | paces fo | or People |
| | | | of the Report |
| | | | ind to Analysis |
| | | - | of Intervention Measures |
| | | | on of schemes |
| | | | Travel/Cycling Provision Interventions |
| | 3.1.2 | | Centre Interventions |
| | 3.1.3 | | bourhood Interventions |
| 4 | | • | ta Sources and Assessment of Intervention Measures |
| | | | rces |
| | | | Review |
| | | • | nal Strategy Overview |
| | 4.2 | | Cycling |
| | 4.2 | | Valking |
| | 4.2 | | Veighbourhoods |
| | | | Strategy Review |
| | 4.2.3 | | gic Assessment of Measures |
| | | | f Public Consultation Responses |
| | 4.3.1 | | uction and Data Collection Methodology |
| | 4.3.2 | | ode Data Analysis |
| | 4.3.3 | | Analysis |
| | 4.3 | | lave the Spaces for People measures encouraged you to walk or cycle more in the past year? |
| | 4.3 | | Fell us if Spaces for People has had a positive or negative impact on your journeys around Glasgow? |
| | 4.3 | | lave the Spaces for People Measures Supported Public Health? |
| | 4.3 | | lave the Spaces for People Measures Enabled Social Distancing? |
| | 4.3.4 | | onal Public Consultation Comments |
| | 4.3.5 | | oth Analysis: Analysis of Retain and Remove Data |
| | 4.3 | | Statistical Analysis – Binomial Test |
| | 4.3.6 | | Consultation Assessment |
| | | | f Cycle Count Data |
| | 4.4.1 | | collection process |
| | 4.4.2 | | ig Usage Assessment |
| F | | | Summary & Recommendations |
| 5 | V2265 | Sinence | Summary & Necommendations |



| 5 |
|---------|
| 6 |
| 6 |
| 6 |
| 6 |
| 7 |
| 7 |
| |
| 14 |
| 15 |
| .20 |
| 20 |
| |
| 20 |
| 21 |
| 23 |
| 23 |
| 23 |
| 25 |
| 25 |
| 25 |
| 25 |
| 26 |
| 26 |
| 27 |
| 31 |
| 31 |
| 33 |
| 33 |
| 33 |
| .34 |

| 6 | Cor | nclusions |
|---|-----|--|
| | 5.3 | Recommendations |
| | 5.2 | External Considerations |
| 4 | 5.1 | Overall Assessment Breakdown and Summary |

Table of figures

| Figure 2-1 Report Assessment Structure Figure 3-1: Pop-up Cycle Lane on Kelvin Way |
|--|
| Figure 3-4: City Centre Interventions at George Square |
| Figure 4-1 Active Travel Framework Visions and Objectives [3] |
| Figure 4-2: Quantity of Survey Responses by Postcode Location |
| Figure 4-3: Survey Responses Chart - Have the Spaces for People measures encouraged you to walk or cycle more in the last year? |
| Figure 4-4: Survey Responses Chart - Tell us if Spaces for People has had a positive or negative impact on your journeys around Glasgow? |
| Figure 4-5: Survey Responses Chart – Have the Spaces for People measures supported public health? |
| Figure 4-6: Survey Responses Chart – Have the Spaces for People measures enabled social distancing? |
| Figure 4-7: Active Travel/Cycling Measures – Public Consultation Feedback Word Cloud |
| Figure 4-8: City Centre Interventions – Public Consultation Feedback Word Cloud |
| Figure 4-9: Neighbourhood Interventions – Public Consultation Feedback Word Cloud |
| Figure 4-10: Active Travel/Cycling/Pop-up Cycle Lane Interventions - Retain and Remove data graphical comparison |
| Figure 4-11: City Centre Interventions - Retain and Remove data graphical comparison |
| Figure 4-12: Neighbourhood Interventions - Retain and Remove data graphical comparison |
| Figure 4-13: Temporary Camera Setup Example - Anderston Quay |
| riguro - for remperary cambra coup Example - Anaciden aday |

Appendices

| Appendix A – Strategic Cycle Network |
|---|
| Appendix B – Public Consultation Survey Questionnaire |
| Appendix C – Statistical Analysis of Retain and Remove Data |
| Appendix D – Cycle Count Data (Single Set Count Locations) |



| 34 |
|--------|
| 35 |
| 35 |
| 37 |

| | | | | | | | | | | | | | | | | | | | | | | | | | | | | | | | | | | | | | | | | | | 6 |
|---|-----|-------|---|-----|-----|---|-----|-----|---|-----|-----|--|---|---|------|---|---|-----|--|---|---|-----|-----|---|---|-----|------|---|---|---|-----|-----|-----|-----|---|-----|-----|---|-----|-----|-------|----------|
| | | | | | | | | | | | | | | | | | | | | | | | | | | | | | | | | | | | | | | | | | | 7 |
| | | | | | | | | | | | | | | | | | | | | | | | | | | | | | | | | | | | | | | | | | | |
| | | | | | | | | | | | | | | | | | | | | | | | | | | | | | | | | | | | | | | | | | | 7 |
| | | | | | | | | | | | | | | | | | | | | | | | | | | | | | | | | | | | | | | | | | | 7 |
| • | ••• | • | | | | | | | | ••• | | | • | | | | | | | • | | ••• | | | | • | | | • | | | • | | | | • • | | | | | | 7 |
| | | | | | | | | | | | | | | | | | | | | | | | | | | | | | | | | | | | | | | | | | 2 | 20 |
| | | | | _ | | | | | | | | | | | | | | | | | | | | | | | | | | | | | | | | | | | | | 2 | 24 |
| | | | | | | | | | | | | | | | | | | | | | | | | | | | | | | | | | | | | | | | | | | 25 |
| | | | | | | | | | | | | | | | | | | | | | | | | | | | | | | | | | | | | | | | | | | .5 25 |
| | | | | | | | | | | | | | | | | | | | | | | | | | | | | | | | | | | | | | | | | | | |
| • | ••• | • | • | • • | • • | • | • • | • • | • | • • | • • | | • | • | | • | • | • • | | • | • | • • | • • | • | • | ••• | | • | • | • | ••• | • • | ••• | • • | • | • • | • • | • | • • | • • | 2 | 25 |
| | | | | | | | | | | • • | | | | | | | | | | | | ••• | | | | ••• | | | | | | | | | | | | | | | 2 | 26 |
| | | | | | | | | | | | | | | | | | | | | | | | | | | | | | | | | | | | | | | | | | 2 | 26 |
| | | | | | | | | | | | | | | | | | | | | | | | | | | | | | | | | | | | | | | | | | | 26 |
| | | | | | | | | | | | | | | | | | | | | | | | | | | | | | | | | | | | | | | | | | | 27 |
| | | | | | | | | | | | | | | | | | | | | | | | | | | | | | | | | | | | | | | | | | | |
| | | | | | | | | | | | | | | | | | | | | | | | | | | | | | | | | | | | | | | | | | | 8 |
| | | | | | | | | | | | | | | | | | | | | | | | | | | | | | | | | | | | | | | | | | | 9 |
| • | | | | | | | | | | ••• | | | | | | | | | | | | | | | | ••• | | | | | | | | | | | | | | | 3 | 60 |
| | | | | | | | | | | | | | | | | | | | | | | | | | | | | | | | | | | | | | | | | | 3 | 3 |
| | | | | | | | | | | | | | | | | | | | | | | | | | | | | | | | | | | | | | | | | | | |

| | | - | - | | | | • • | | • • | | | | ••• | | | ••• | - | | | • | | | | | | 3 | 88 | 3 |
|--|-----|-------|-------|------|-----|--|-----|--|-----|--|---|--|-----|--|------|-----|-------|--|--|-------|--|------|--|--|--|---|----|---|
| | ••• | | | | | | | | | | | | | | | ••• | | | | | | | | | | 3 | 39 | 9 |
| | ••• | | | | | | | | | | - | | | | | | | | | | | | | | | 4 | ĻΖ | 1 |
| | | | | | ••• | | | | ••• | | | | | | | | | | | | | | | | | 7 | 1 | I |

Executive Summary 1

Glasgow City Council has introduced a number of Spaces for People temporary measures as a result of the Covid_19 pandemic, including widened footways, pop-up cycle lanes and pedestrianisation zones using road space, giving priority to those walking, cycling, and wheeling.

This report provides an overview of these measures, documents the analysis and evaluation of relevant data, sets out a process to enable an assessment of the individual measures and presents recommendations for either the removal or retention.

Three main elements were used to form the assessment criteria:

- Alignment with national and local strategic aims;
- Public opinion of whether measures should be retained or removed, and;
- Usability statistics from cycle count data.

Following the analysis and evaluation of the available data, each measure was assessed against the three respective elements to form an overall assessment result. The results of the assessment, supplemented with an analysis of external considerations, were then used to determine whether the individual measure should be retained or removed.

The overall assessment recommendations are presented in Tables 1-1, 1-2 & 1-3. The tables show that all the Spaces for People active travel/cycling provision and city centre (excluding the measures on Gordon Street) interventions implemented by Glasgow City Council should be retained as permanent features. In addition, four neighbourhood interventions at Shawlands, Dennistoun, Pollokshields East and Kelvin Way should also be retained as permanent features.

| Spaces for People – Active Travel/Cycling Provision Measures | Overall Assessment Recommendation |
|---|--------------------------------------|
| Pop-up cycle lane - Riverside (Broomielaw) | Retain |
| Pop-up cycle lane - Bilsland Drive | Retain |
| Pop-up cycle lane - Hawthorn Street | Retain |
| Pop-up cycle lane - Dumbreck Road | Retain |
| Pop-up cycle lane - Provanmill Road | Retain |
| Pop-up cycle lane - Great Western Road | Retain |
| Pop-up cycle lane - London Road | Retain |
| Pop-up cycle lane - Wallacewell Road | Retain |
| Pop-up cycle lane - Cambridge Street | Retain |
| Pop-up cycle lane - Gorbals Street | Retain |
| Pop-up cycle lane - Cumbernauld Road | Retain |
| Pop-up cycle lane - Brockburn Road | Retain |
| Pop-up cycle lane - Braidcraft Road | Retain |
| Pop-up cycle lane - Howard Street | Retain |
| Pop-up cycle lane - Royston Road | Retain |
| Pop-up cycle lane - Clarence Drive | Retain |
| Pop-up cycle lane - Argyle Street | Retain |

Table 1-1: Overall Assessment Recommendations - Cycle Provision Measures

Spaces for People – City Centre Interver

Footway widening, including urban greenin Merchant City

Footway widening and road closures Geore Square (including Urban Greening)

Footway widening, City Centre Bus Stops a Travel Hubs

Table 1-2: Overall Assessment Recommendations - City Centre Interventions

| Spaces for People – Neighbourhood Interventions | Overall Assessment Recommendation |
|---|--------------------------------------|
| People Friendly Streets – Shawlands (Waverley Park) | Retain |
| People Friendly Streets - Dennistoun | Retain |
| People Friendly Streets - Pollokshields East | Retain |
| Road Closures & urban greening – Kelvin Way | Retain |
| Footway widening - Finnieston | Remove |
| Footway Widening - Byres Road | Remove |
| Footway widening - Partick | Remove |
| Footway widening - Bridgeton | Remove |
| Footway widening - Shawlands | Remove |
| Footway widening - Cessnock | Remove |
| Footway widening - Parkhead | Remove |
| Footway widening - Tollcross | Remove |
| Footway widening - Easterhouse | Remove |

Table 1-3: Overall Assessment Recommendations - Neighbourhood Interventions



| Overall Assessment Recommendation |
|--------------------------------------|
| Retain |
| Retain |
| Retain |
| |

2 Introduction

2.1 **Spaces for People**

Glasgow City Council has introduced a number of Spaces for People temporary measures in 2020 and 2021, including widened footways, pop-up cycle lanes and pedestrianisation zones using road space, giving priority to those walking, cycling, and wheeling. To allow quick installation of the Spaces for People measures within the available budget and given the temporary nature of the schemes, low-cost materials have been used, such as rubber kerbs and plastic barriers.

Spaces for People is a national programme, enabling local authorities to carry out temporary changes that make it safer for people to walk, wheel or cycle, while maintaining physical distancing, during the Covid-19 pandemic. The programme is supported by funding from the Scottish Government and administered by Sustrans.

Local authorities would, under normal circumstances, introduce changes to the road network using Traffic Regulation Orders (TROs), which is a lengthy process that requires consultation. However, the Covid-19 pandemic was identified as a danger to the public by the Scottish Government, therefore Temporary Traffic Regulation Orders (TTROs) have been used to implement the Spaces for People measures throughout the country. TTROs require no prior consultation and are relatively flexible, which allows local authorities the opportunity to assess and put in place temporary measures promptly and responsively.

The Spaces for People programme, whilst primarily a response to a public health crisis, has allowed Glasgow City Council to test and gather evidence on the range of interventions possible to deliver on ambitions set out in the national policies, proposed in emerging local policy and, for some areas, provide valuable data for projects such as the Avenues projects. This information will be used for informing what is possible to help reduce demand for car-based travel and to support people in Glasgow to make healthier, more sustainable travel choices.

2.2 Purpose of the Report

In a meeting in June 2020, Glasgow City Council's City Administration Committee agreed that all temporary measures implemented under the Spaces for People programme should be evaluated with a view to making them permanent where appropriate. It was also agreed during the meeting that upon completion of a full local consultation, a report should be submitted to the appropriate committee which will evaluate the retention or removal potential of each individual measure, before any relevant TTROs and other temporary measures expire.

This report will therefore present recommendations for the retention and/or removal of the Spaces for People measures implemented by Glasgow City Council. The report will also document the analysis of available data and the assessment process. Figure 2-1 below outlines the main activities carried out, forming the structure of this report.

| Identification of Intervention Measures |
|--|
| Review Data Source Outputs & Assessment of Intervention Measures |
| Assessment Summary & Recommendations |
| Conclusions |

Figure 2-1 Report Assessment Structure

23 Background to Analysis

Following the introduction of the Space for People measures, data has been collected by Glasgow City Council to assist with determining the overall impact that each of the interventions has had universally across Glasgow. The data collected falls into three distinct categories, which are described below. These categories and the data within will form the basis of a three-stage assessment process.

- 4.2.
- consultation refer to Section 4.3.
- 4.4.

Whilst the above three categories will (where possible) form the basis for all analyses, in some instances it is important to take into account other external considerations when making recommendations on the future of a Spaces for People measure; this allows a wider viewpoint to be considered. An example of this is where current measures are only feasible due to the closure of commercial space or the temporary termination of a public transport link/service which occurred during the Covid-19 pandemic and the retention of the measures would have a detrimental impact. Or where a future development/project already exists in the same space and will have an impact on the future of the measures. External factors will therefore be taken into consideration (where applicable) as part of the overall assessment and recommendations process.



• Strategic Review: Relevant national and local policies are reviewed to ensure that any measures retained permanently will align with strategic aims and objectives. Additionally, any overlaps with pre-approved schemes and local projects which are currently being developed will be taken into consideration. Further information regarding the strategic assessment can be found in Section

• Public Consultation Surveys: Glasgow City Council undertook a public consultation survey for the Spaces for People scheme over 6 weeks between May and June 2021. The survey collected the views of the general public, disability groups, businesses, and community groups on each of the measures implemented within Glasgow, as well as their opinions on the overall impact the Spaces for People scheme has had on the city. For more detail on the public

• Cycle Count Data: In order to understand the usage of each of the cycling measures, cycle traffic counts were recorded on all Spaces for People measure locations over two separate time periods. The first round of cycle counts were undertaken between July and November 2020, just after the intervention measures were implemented. The second round of cycle counts were completed in April 2021. For further details on the cycle counts and analysis, refer to Section

Identification of Intervention Measures 3

3.1 Description of schemes

As part of the Spaces for People programme, Glasgow City Council have implemented a number of temporary interventions. The tables below list and describe these measures, which have been divided into three separate categories: Active Travel/Cycling Provision, City Centre Interventions and Neighbourhood Interventions.



Figure 3-1: Pop-up Cycle Lane on Kelvin Way



Figure 3-2: Pop-up Cycle Lane on Great Western Road



Figure 3-3: Pop-up Cycle Lane on Cambridge Street



Figure 3-4: City Centre Interventions at George Square



3.1.1 <u>Active Travel/Cycling Provision Interventions</u>

17 temporary "pop-up" cycle lanes have been installed with the aim of encouraging cycling for everyday journeys during the Covid-19 restrictions. Varying levels of segregation from vehicular traffic has been achieved within these interventions by using soft segregation measures such as red and white traffic wands, MiniOrca/Armadillo separators, or planters. *Table 3.1* below identities and describes all the cycling intervention measures.

| Spaces for People Measure | Scheme Summary | Location Plan |
|---|--|---|
| Pop-up cycle lane – Riverside (Broomielaw) | New temporary cycle lane running 1.5 miles between Saltmarket and the Clyde Arc. Intended for westbound travel only, the lane also utilises a stretch of the Fastlink bus lane. | Angles Street Magines Street |
| Pop-up cycle lane – Clarence Drive | Soft segregation added to existing cycle lanes. | |
| Pop-up Cycle Lane – London Road | Installation of new cycle lanes with soft segregation and upgrades to existing bus stops. | Constrained and and any constrained and any constrained and any constrained and any constrained any constraine |





| Spaces for People Measure | Scheme Summary | Location Plan |
|---|---|--|
| Pop-up cycle lane – Great Western Road | Introduction of nearside with-flow cycle lanes, with soft segregation using red and white traffic wands where possible. | Dumchapel Drow Colling of the Drow Colling of |
| Pop-up cycle lane – Cumbernauld Road | Soft segregation added to existing advisory cycle lanes and upgrades to existing bus stops. | the state of the s |
| Pop-up cycle lane - Provanmill Road | Soft segregation added to existing advisory cycle lanes. | P Park Greenride Street Riddrie Park Cemetery P Park Greenride Street Riddrie Park Cemetery Riddrie Park Cemetery Riddrie Park Cemetery Riddrie Park Cemetery |





| Spaces for People Measure | Scheme Summary | Location Plan |
|--|--|--|
| Pop-up cycle lane – Bilsland Drive | Introduction of nearside with flow cycle lanes in both directions, with segregation where possible. Bilsland Drive from the canal in the west to Balmore Road in the East. | And a second sec |
| Pop-up cycle lane – Hawthorn Street | Installation of new cycle lanes between Balmore Road and Memel St/Elmvale Street, linking to the shared path toward Springburn Shopping Centre; running in both directions, including soft segregation where possible. | Property & Contract Street Internant Street Addition Storet Internant Street Internant Street Int |
| Pop-up cycle lane – Brockburn Road | Installation of new cycle lanes with soft segregation where possible, running in both directions between Peat Road and Crookston Road. | Personal and the second distance of the secon |





| Spaces for People Measure | Scheme Summary | Location Plan |
|--|---|---|
| Pop-up cycle lane – Braidcraft Road | Installation of new cycle lanes with soft segregation, running in both directions between Levernside Road and Corkerhill Road. | The second secon |
| Pop-up cycle lane – Howard Street | Soft segregation added to the existing advisory contra-flow cycle lane between Jamaica Street and Dunlop Street. | Midland Street Widland Street Howard Street Baint Enoch St Enoch Shopping Centra Baint Enoch St Enoch Shopping Centra Baint Street Clyde Street Baint Enoch St Enoch Shopping Centra Baint Enoch St Enoch Shopping Centra Baint Enoch St Enoch Shopping Centra Baint Enoch Street Baint Enoch |
| Pop-up cycle lane – Royston Road | Installation of a new two -way cycle lane with soft segregation. | |





| Spaces for People Measure | Scheme Summary | Location Plan |
|---|---|---|
| Pop-up cycle lane – Wallacewell Road | Soft segregation added to existing advisory cycle lanes. | |
| Pop-up cycle lane – Dumbreck Road | Installation of a new two-way cycle lane with segregation, linking Pollock Park and Bellahouston Park. | Amark Baland |
| Pop-up cycle lane – Cambridge Street | Installation of a new two-way cycle lane with segregation, running from Sauchiehall Street and Cowcaddens Road. | Bacchevels Street Hild Street Hild Street Hild Street Bacchevels Street Hild Street Bacchevels Street Bacchevels Street Bacchevels Street Bacchevels Street Bacchevels Street Bacchevels Street Bacchevels Street |





| Spaces for People Measure | Scheme Summary | Location Plan |
|------------------------------------|---|--|
| Pop-up cycle lane – Argyle Street | Installation of one-way westbound cycle lane. Footway widening to allow increased passenger queuing space at Central Station. It should be noted that the measures implemented at this location are as a result of the temporary termination of a public transport service. | Codocial Street Alone Street Al |
| Pop-up cycle lane – Gorbals Street | Installation of a new northbound cycle lane with soft segregation running between Norfolk Street and Clyde Street. | River Clyde River Clyde River Clyde River Clyde River Clyde River Clyde River Clyde River Clyde River Clyde |

Table 3-1: Description of Cycling Interventions





3.1.2 <u>City Centre Interventions</u>

Three separate city centre interventions have been carried out by Glasgow City Council through the Spaces for People programme. These interventions are aimed at providing additional space to allow pedestrians to maintain social distancing within the city centre, including measures such as temporary footway widening, bus stop extensions and road closures. *Table 3.2* below identities and describes all of the city centre intervention measures.

| Spaces for People Measure | Scheme Description | Location Plan |
|---|---|--|
| Footway widening, City Centre Bus Stops and Travel Hubs | Bus stop extensions built on heavily used routes such as Gordon Street, George Street, Renfield Street and Glassford Street. Parking bays removed on Montrose Street in order to widen footways. | |
| Footway widening and road closures George Square (including Urban Greening) | Stone planters, greenery and new seats installed in and around George Square. New surfacing applied to the roads immediately adjacent to George Square, with complementary work around St Vincent Place and Queen Street. Footway widening and space for business created by replacing the parking bays with decking and planting. | Lechanger Street Str |
| Footway Widening urban greening – Merchant City | Installation of decorative timber planters on carriageway at number of locations around Merchant City placed at or beside licenced premises. | Remaining of the second |

Table 3-2: Description of City Centre Interventions





3.1.3 <u>Neighbourhood Interventions</u>

Glasgow City Council has implemented temporary People Friendly Streets areas through the Spaces for People programme within three neighbourhoods in Glasgow. People Friendly Streets aim to reduce or prevent access to through motorised vehicle traffic in residential areas which are regularly used as rat-runs or to avoid main roads, consequently making neighbourhoods quieter, calmer and pleasant areas to live in and where active travel is more appealing. In addition to the People Friendly Streets measures localised footway widening and road closures have also been implemented within various neighbourhoods of Glasgow. *Table 3.3* below identities and describes all the neighbourhood intervention measures.

| Spaces for People Measure | Scheme Description | Location Plan |
|--|---|--|
| People Friendly Streets – Dennistoun | Widening of footways and reducing or preventing access to 'through' motor traffic. | Accurate a provide the street of the street |
| People Friendly Streets – Shawlands (Waverley Park) | Temporary barriers installed outside the school gates to allow social distancing space and to prevent vehicles waiting on the school keep clear zig zags. White hatching around a busy junction in order to deter vehicles from parking at the junction corners given that this is a main route from the school to the train station. Junction markings also brought forward to assist with sightlines. | Control Contro |





| Spaces for People Measure | Scheme Description | Location Plan |
|--|---|--|
| People Friendly Streets – Pollokshields East | Kenmure Street closed to all traffic (except cycles) between McCulloch Street and St Andrew's Road; whilst McCulloch Street is now a one-way street (eastbound) between Shields Road and Kenmure Street. | Saint Andrews Crescent Saint Andrews Crescent WYS Drive Maxwell Avenue Albert Drive Albert Drive Albert Drive Albert Drive |
| Road closures and urban greening – Kelvin Way | Local closure from Sauchiehall Street to the access of the museum car park, allowing northbound traffic only and both north and southbound cycle traffic permitted. A full vehicle closure thereafter up to University Avenue. | Place University Avertual Street University of Glasgow and Street Street School Street Kelvin Hillhead Primary School Street Kelvin School Street Kelvin Park School School Street School Street School School Street School Street School School Street School School Street School Schoo |





| Spaces for People Measure | Scheme Description | Location Plan |
|-------------------------------|---|---|
| Footway Widening – Byres Road | Footway widening using immediate road space. | HILLHEAD Prince's Terrace Lane addition the constraints of the cons |
| Footway Widening - Finnieston | Footway widening using immediate road space. | T Sports terrer Dig Dunnarion Road T Sports terrer Dig Dunnarion Road T Sports terrer Dig Dunnarion Road T Sports Terrace East (s ⁶ Kelvingrove Park Kelvingrove |
| Footway Widening - Partick | Footway widening using immediate road space. | Burgh Hall Street George Street Boos Beith Street Boos Boos Boo Boo Boos Boos Boos Boos |
| Footway Widening - Bridgeton | Main Street, south of Dalmarnock Road, the road narrowed by 2 metres to accommodate footway widening. | A Contraction of the street of |





| Spaces for People Measure | Scheme Description | Location Plan |
|------------------------------|--|--|
| Footway Widening - Shawlands | The south side of Deanston Drive is narrowed by two metres on a section of road between Skirving Street and Afton Street, with extra space for people made available by repurposing the immediate road space usually occupied by parked vehicles. | And the second s |
| Footway Widening - Cessnock | The north side of Paisley Road West narrowed by 2 metres between Harley Street and Cessnock Street. | Contract Parks Contract Parks |
| Footway Widening -Parkhead | Widened footways on both sides of Westmuir Street (between Gallowgate and Crail Street). | The Forge Decomposition Shettleston Road Manual Street Forge Market Wellington Street Westmuit Street |
| Footway Widening -Tollcross | Widened footways on Tollcross Road (50m west of Crail Street to Maukinfauld Road) and Tollcross Road (between Wellshot Road and Anworth Street). | Tolkens Part Tolkens Part To |





| Spaces for People Measure | Scheme Description | Location Plan |
|-------------------------------|---|--|
| Footway Widening -Easterhouse | Widened footways on Bogbain Rd, Shandwick St & Westerhouse Rd. | totaling the product Ray days of the horizon of the |

Table 3-3: Description of Neighbourhood Interventions





Review of Data Sources and Assessment of Intervention 4 Measures

4.1 Data Sources

Three primary sources have been identified by Glasgow City Council which will be used to provide the relevant data and form the basis of the assessment criteria for the Spaces for People intervention measures assessments. The three data sources are:

- Strategic Library: A library of national and local policy, strategy, and framework documents.
- Public Consultation Survey: Responses to a recent Spaces for People related online public consultation survey.
- Cycle Count Data: Count data taken at the location of each of the cycling • intervention measures.

4.2 Strategic Review

The Spaces for People interventions, although primarily a response to the Covid-19 pandemic/public health often overlapped with existing government policies and the strategic aims such as increasing pedestrian space. It is therefore considered appropriate to review policies, strategies and plans to highlight both national and local commitments and long-term aspirations related to walking, cycling and city centre neighbourhoods, aligning with the Spaces for People measure type categories.

4.2.1 National Strategy Overview

Various policy documents have been developed by the Scottish Government which have the collective aim of reducing travel by car and promotion of active travel and use of public transport in Scotland. These policies emphasise the value in the continual investment and improvement of walking and cycling infrastructure.

Transport Scotland's Active Travel Framework presents the vision, objectives, and anticipated outcomes for active travel in Scotland for 2030. These are summarised in Figure 4-1.

4.2.1.1 Cycling

Transport Scotland's Corporate Plan 2020-21 [2] sets out how the Scottish Government will support delivery of the national transport priorities. One of the main objectives within the plan is to invest in transformational active travel projects, such as infrastructure improvements, access to bikes and behaviour change schemes.

4.2.1.2 Walking

One of the main strategic aims of The National Walking Strategy is to provide better walking environments throughout Scotland by "developing and managing attractive, well designed places and signed routes close to where people live and work, we will encourage people to use them on a regular basis for health, recreation, sport and active travel" [1].

4.2.1.3 Neighbourhoods

The Government's Programme for Scotland sets out the actions that will be taken by the Scottish Government in the coming year and beyond. One of these actions is to continue to build on the work with local government in taking forward the 20-minute neighbourhood initiative which means:

"you can do your shopping, join in with leisure activities, take your children to school, find local services like your GP practice and ideally get to work - all within easy access environment that encourages active travel to promote health and well-being" [4].

| We value, enjoy, protect and enhance our environment | We live in communities that are inclusive, empowered, resilient and safe | We are healthy and active | We tackle sharing opp wealth ar more e |
|--|---|------------------------------|---|
|--|---|------------------------------|---|





| Increase the number of people choosing walking, cycling and wheeling in Scotland | High quality walking, cycling and wheeling infrastructure is available to all | Walking, cycling safer |
|--|---|---------------------------|
| | | |

Figure 4-1 Active Travel Framework Visions and Objectives [3]

4.2.2 Local Strategy Review

Glasgow City Council have created a number of strategy documents and plans to complement and support the suite of national policies developed by the Scottish Government. These documents aim to set out in greater detail the vision, objectives, targets, and actions for increasing levels of walking and cycling, and creating liveable neighbourhoods and communities within Glasgow. Relevant examples of such local strategy documents have been provided below.

- Glasgow City Centre Transport Strategy;
- Active Travel Strategy; .
- City Centre Living Strategy;
- GCC Strategic Plan; •
- Strategic Plan for Cycling.

[1] Gov.scot. 2021. Let's get Scotland Walking - The National Walking Strategy. [online] Available at: https://www.gov.scot/publications/lets-scotland- alking-national-walking-strategy/> [Accessed 5 August 2021]

[2] Transport.gov.scot. 2020. Transport Scotland Corporate Plan. [online] Available at: https://www.transport.gov.scot/media/48990/transport-scotland corporate-plan-2020-21.pdf> [Accessed 5 August 2021].

[3] Transport.gov.scot. 2019. Active Travel Framework. [online] Available at: https://www.transport.gov.scot/media/47158/sct09190900361.pdf> [Accessed 5 August 2021].

[4] Gov.scot. 2021, Protecting Scotland, Renewing Scotland: The Government's Programme for Scotland 2020-2021, [online] Available at: [Accessed 5 August 2021].



of where you live. It also means having greenspace on your doorstep and a local

If implemented in the appropriate way active travel and liveable neighbourhood measures can make an important contribution towards Glasgow City Council's commitment to 'prioritise sustainable transport across the city' and also support the main themes of Glasgow City Council's Strategic Plan:

- A Thriving Economy
- A Vibrant City
- A Healthier City
- A Sustainable and Low Carbon City
- Resilient and Empowered Neighbourhoods

Strategic Assessment of Measures 4.2.3

As highlighted in previous chapters, the main aim of the Spaces for People measures has been to provide temporary infrastructure so that everyone is able to move around their local area safely, while keeping to physical distancing requirements during the COVID-19 pandemic. However, the strategic assessments of the Spaces for People measures implemented by Glasgow City Council will not focus on the temporary nature of the interventions but instead look at the long-term potential of the individual schemes. Within this context it can be observed that the Spaces for People measures implemented by Glasgow City Council generally align with both national and local active travel and sustainability goals and objectives.

It should be noted that no data relating to any economic impacts has been provided by GCC and therefore will not be included within this assessment.

The strategic assessment associated with the active travel/cycling measures is based upon a comparison of Glasgow City Council's aspirational strategic cycle network against the locations of the implemented measures. The strategic cycle network map has been created by Glasgow City Council building upon the route map created as part of the Strategic Plan for Cycling. The map sets out the minimum required for a functional network across the city. The strategic cycle network map can be viewed in Appendix A.

The strategic cycling network was developed using an iterative approach. The first iteration allowed the production of an initial network skeleton which was completed by using an algorithmic approach on GIS by coding in locations of key destinations (Schools, commerce, Glasgow Life etc) and identified buildable roads (>10m carriageway), current cycle infrastructure.

Subsequent manual iterations were then undertaken working towards the goal of setting out a cycle network which would:

- Satisfy Cycling by Design requirements for medium level of service (interaction with low traffic streets through liveable neighbourhoods plan would provide a high level of service);
- Adjust links to maximise chances of passive surveillance for the social safety considerations also routes which would have a chance of having a good level of lighting at all times;
- Include specific neighbourhoods and streets which the algorithm missed due to road layout.

By comparing the location of the Spaces for People measures with the strategic cycle network it is possible to determine whether or not there are any overlaps.

There are also a number of schemes such as The Avenues, City Ways, Silverburn and Quietways projects being developed and will be permanently implemented by Glasgow City Council in the near future, which incorporate some degree of active travel elements

and will therefore achieve the aforementioned national and local strategic goals. In addition to these future schemes implemented by Glasgow City Council there are also local projects currently being developed by a number of community groups such as Flourishing Molendinar. A portion of these future schemes and local projects are in locations where the Spaces for People measures have been implemented and as such will be taken into consideration within the strategic assessment process.

The strategic assessment will also consider if the implemented Spaces for People measures link to any existing core paths within the City. Glasgow's core paths network aims to provide a safe and unobstructed series of routes throughout the City, linking people to key destinations.

Table 4.1 below provides a breakdown of the strategic assessment categories for the active travel/cycling measures, including their assigned colour, which will be used to identify the results of the assessment.

| Overlaps Strategic Route | Overlaps Strategic Route | Links to Strategic Routes | |
|--------------------------|--------------------------|---------------------------|---------------------|
| & Future Schemes | or Future Schemes | & Core Paths | No Links or Overlap |
| | | | |
| | | | |

 Table 4-1: Strategic Assessment Result Categories – Cycling Measures

The results of the strategic assessment for the active travel/cycling measures are presented in Table 4.2 below.

| Spaces for People – Active Travel/Cycling | |
|---|---|
| Provision Measures | Strategic Assessment Result |
| Pop-up cycle lane – | Overlaps strategic cycle network and The Avenues – Block B |
| Riverside (Broomielaw/Anderston Quay) | project. |
| Pop-up cycle lane – Clarence Drive | Overlaps strategic cycle network only |
| Pop-up cycle Lane – London Road | Overlaps strategic cycle network and the East City Way project. |
| Pop-up cycle lane – Great Western Road | Overlaps strategic cycle network only |
| Pop-up cycle lane – Cumbernauld Road | Overlaps strategic cycle network and the Flourishing Molendinar project. However, East section of the measures does not overlap therefore, assessment category reduced accordingly. |
| Pop-up cycle lane – Provanmill Road | Overlaps strategic cycle network and the Flourishing Molendinar project. However, Langdale Street section of the measures does not overlap therefore, assessment category reduced accordingly. |
| Pop-up cycle lane – Bisland Drive | Overlaps strategic cycle network only |
| Pop-up cycle lane – Hawthorn Street | Overlaps strategic cycle network only |
| Pop-up cycle lane – Brockburn Road | Overlaps strategic cycle network only |
| Pop-up cycle lane – Braidcraft Road | Overlaps strategic cycle network only |
| Pop-up cycle lane – Howard Street | Overlaps strategic cycle network and The Avenues – Block A project. |
| Pop-up cycle lane – Royston Road | Overlaps strategic cycle network and the Flourishing Molendinar project. |
| Pop-up cycle lane – Wallacewell Road | Overlaps strategic cycle network and the NEATr project. |
| Pop-up cycle lane – Dumbreck Road | Overlaps strategic cycle network only |
| Pop-up cycle lane – Cambridge Street | Overlaps strategic cycle network and The Avenues – Block A (Underline Phase 1) project. |
| Pop-up cycle lane – Argyle Street | Overlaps strategic cycle network and The Avenues – Block A project. |
| Pop-up cycle lane – Gorbals Street | Overlaps strategic cycle network and the South City Way project. |

Table 4-2: Strategic Assessment Results of Active Travel/Cycling Measures



As described in Section 3.1.2, the city centre interventions implemented by Glasgow City Council include localised footway widening, bus stop enhancements and road closures. Therefore, the strategic cycle network used as part of the strategic cycling assessments would not be appropriate to use for the city centre interventions assessments.

Table 4.3 provides the breakdown of the strategic assessment categories for the city centre interventions, including their assigned assessment colour. The footway widening only measures have been treated as "does not achieve strategic aims" as these types of interventions have been implemented primarily to provide space for social distancing reasons.

| Achieves Strategic Aims & | Achieves Strategic Aims & | Some Elements of SfP | |
|---------------------------|---------------------------|---------------------------|---------------------------|
| All Elements of SfP | Some Elements of SfP | Measures Achieve | Does not Achieve |
| Measures Overlap Future | Measures Overlap Future | Strategic Aims or Overlap | Strategic Aims or Overlap |
| Scheme Proposals | Scheme Proposals | Future Scheme Proposals | Future Scheme Proposals |
| | | | |
| | | 5 1 | 5 |

Table 4-3: Strategic Assessment Result Categories - City Centre Interventions

The results of the strategic assessment for the city centre interventions are presented in Table 4.4 below.

| Spaces for People – City Centre | |
|---|--|
| Interventions | Strategic Assessment Result |
| Footway widening, City Centre Bus Stops and | Some elements of the measures achieve strategic aims (travel |
| Travel Hubs | hub). |
| Footway widening and road closures George | Some elements of the measures achieve strategic aims and |
| Square (including Urban Greening) | overlap future scheme (Avenues – Block C project). |
| Footway Widening urban greening – Merchant | Some elements of the measures achieve strategic aims and |
| City | overlap future scheme (Liveable City project). |

 Table 4-4:
 Strategic Assessment Results of City Centre Interventions

The neighbourhood interventions include the temporary installation of People Friendly Streets, as described in Section 3.1.3.

Table 4.5 below provides the breakdown of the strategic assessment categories for the neighbourhood interventions, including their assigned assessment colour.

| Achieves Strategic Aims & | Achieves Strategic Aims & | Some Elements of SfP | |
|---------------------------|---------------------------|---------------------------|---------------------------|
| All Elements of SfP | Some Elements of SfP | Measures Achieve | Does not Achieve |
| Measures Overlap Future | Measures Overlap Future | Strategic Aims or Overlap | Strategic Aims or Overlap |
| Scheme Proposals | Scheme Proposals | Future Scheme Proposals | Future Scheme Proposals |
| | | | |
| | | | |

Table 4-5: Strategic Assessment Result Categories – Neighbourhood Interventions

The results of the strategic assessment for the neighbourhood interventions are presented in Table 4.6.

| Spaces for People – Neighbourhood Interventions |
|---|
| People Friendly Streets – Dennistoun |
| People Friendly Streets – Shawlands (Waverley Park) |
| People Friendly Streets – Pollokshields East |
| Road closures and urban greening - Kelvin Way |
| Footway Widening – Byres Road |
| Footway Widening - Finnieston |
| Footway Widening - Partick |
| Footway Widening - Bridgeton |
| Footway Widening - Shawlands |
| Footway Widening - Cessnock |
| Footway Widening - Parkhead |
| Footway Widening - Tollcross |
| Footway Widening - Easterhouse |

Table 4-6: Strategic Assessment Results of Neighbourhood Interventions



| Strategic Assessment Result |
|---|
| Some elements of the measures achieve strategic |
| aims. |
| Some elements of the measures achieve strategic |
| aims and overlap future scheme proposals (Waverley |
| Park LTN). |
| Some elements of the measures achieve strategic |
| aims and overlap a community driven project. |
| Achieves strategic aims and all elements of proposals |
| align with the Get About G3 project. |
| Some elements of the measures overlap future |
| scheme proposals (The Avenues project). |
| Some elements of the measures overlap future |
| scheme proposals (Get About 3 project). |
| Does not achieve strategic aims or overlap future |
| scheme proposals. |
| Does not achieve strategic aims or overlap future |
| scheme proposals. |
| Does not achieve strategic aims or overlap future |
| scheme proposals. |
| Does not achieve strategic aims or overlap future |
| scheme proposals. |
| Does not achieve strategic aims or overlap future |
| scheme proposals. |
| Does not achieve strategic aims or overlap future |
| scheme proposals. |
| Does not achieve strategic aims or overlap future |
| scheme proposals. |
| |

4.3 Review of Public Consultation Responses

4.3.1 Introduction and Data Collection Methodology

Glasgow City Council conducted a consultation exercise aimed at gathering feedback from the public, as well as businesses and community groups. The consultation exercise was an online consultation survey, with questions focusing on the Spaces for People measures implemented by Glasgow City Council. The survey was available over a sixweek period from May 2021 to June 2021.

The survey was advertised by Glasgow City Council using five separate marketing formats:

- Glasgow City Council social media channels, including Facebook and Twitter;
- Publication of survey on Glasgow City Council's News Bulletin on the Glasgow City Council website;
- In-house press releases to local Glasgow news outlets;
- Direct emailing to designated community councils and local ward members;
- GCC consultation hub, a single source online location for all GCC public consultations.

The survey was also available in word format upon request and was provided to several disability groups. The survey questions were developed by an in-house team within Glasgow City Council who drew upon previous examples provided by other local authorities and other surveys prepared by Sustrans. This was then linked to the project aims, goals and measurable deliverables as outlined in the Sustrans Spaces for People grant award. The consultation questionnaire used as part of the online survey can be found in *Appendix B*.

The public consultation generated 3,749 responses from a range of different individuals and organisations. The breakdown of the survey participants is outlined below:

- 3,624 independent survey participants.
- 71 local independent businesses.
- 11 large businesses.
- 5 interested walking groups.
- 7 interested cycling groups.
- 7 disability groups.
- 24 community groups.

4.3.2 Postcode Data Analysis

The postcodes of survey participants were collected within the public consultation and were analysed in relation to the locations of each of the Spaces for People measures. *Figure 4-2* provides an indication of the quantity of survey responses by postcode area. Analysis of all the retain and remove responses for each measure were evaluated in relation to the local responses from the measure's postcode.

The analysis of the postcode data revealed that in some cases the retain/remove responses from people who lived within the postcode area of the individual measure differed to that shown for the overall responses.



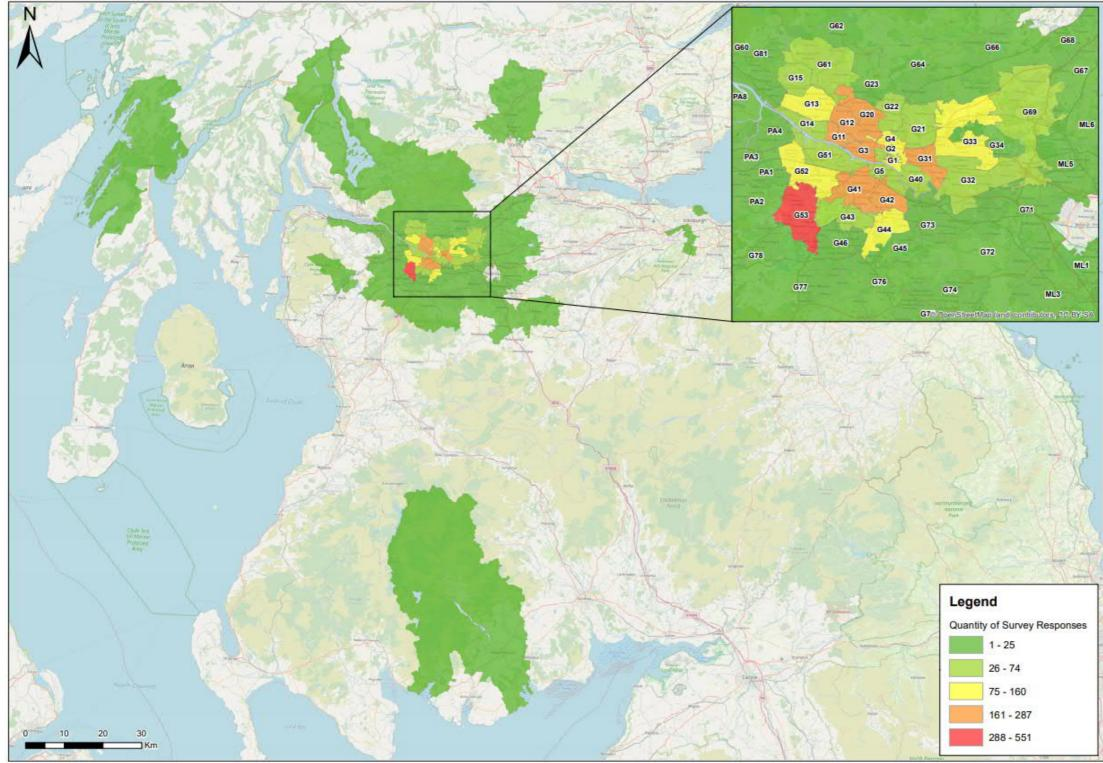


Figure 4-2: Quantity of Survey Responses by Postcode Location



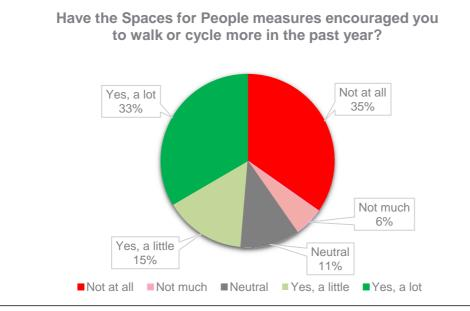
4.3.3 Initial Analysis

The allocation of Spaces for People funding was granted to applications that met the associated criteria, set by Sustrans. The funding criteria comprises three elements: protecting public health, significant focus on essential journeys and immediate delivery. Within the public consultation, the survey participants were asked questions relating to their general opinion of Spaces for People which can be linked to the funding criteria. A sample of these responses have been presented in the following paragraphs.

The initial analysis of the responses from these specific questions suggests, from a public perception, that the Spaces for People measures implemented by Glasgow City Council generally meet the funding criteria set out by Sustrans and therefore the main aims of the Spaces for People programme.

4.3.3.1 Have the Spaces for People measures encouraged you to walk or cycle more in the past year?

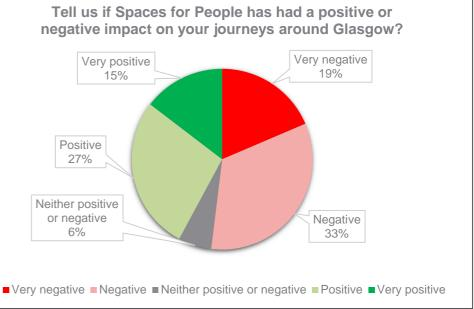
The results showed that 48% of survey participants stated the measures encouraged them to walk or cycle either a lot or a little more in the past year and 41% of survey participants said that the Spaces for People measures encouraged them not much more or did not at all encourage them to walk or cycle more in the past year. See Figure 4-3 below for the distribution of survey answers for this survey question.





4.3.3.2 Tell us if Spaces for People has had a positive or negative impact on your journeys around Glasgow?

Survey participants were asked for their opinion on whether the Spaces for People measures have had a positive or negative impact on their journeys around Glasgow. The results of this question show most participants (52%) stated that Spaces for People have either a negative or very negative impact on their journeys around Glasgow. 42% stated that Spaces for People have either a positive or very positive impact on their journeys around Glasgow. See Figure 4-4 for the distribution of survey answers for this survey question.



your journeys around Glasgow?

4.3.3.3 Have the Spaces for People Measures Supported Public Health? Relating to protecting public health, survey participants were asked whether Spaces for distribution of survey answers for this survey question.

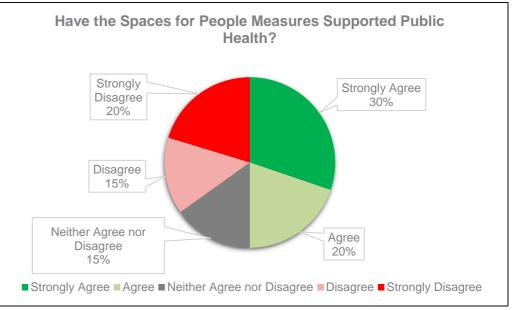


Figure 4-5: Survey Responses Chart – Have the Spaces for People measures supported public health?

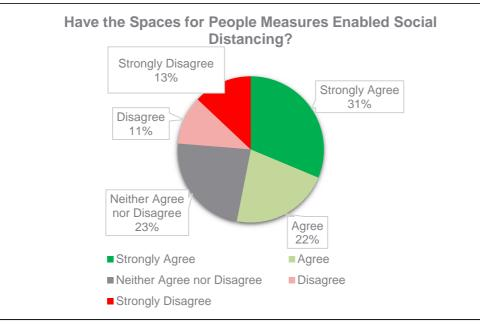


Figure 4-4: Survey Responses Chart - Tell us if Spaces for People has had a positive or negative impact on

People has supported public health. The results show that half (50%) of participants either agree or strongly agree with the statement. In contrast, 35% of survey participants disagree or strongly disagree with the statement. See Figure 4-5 below for the

4.3.3.4 Have the Spaces for People Measures Enabled Social Distancing?

With the increased requirement for physical distancing because of the Covid-19 pandemic, survey participants were asked for their opinion on whether Spaces for People have enabled social distancing. The results show that there is an overall majority (53%) that either agree or strongly agree with the statement, while a smaller number (24%) of participants either disagree or strongly disagree with the statement. See Figure 4-6 below for the distribution of survey answers for this survey question.





4.3.4 Additional Public Consultation Comments

To supplement the pre-set questions provided within the public consultation survey, questionnaire users were given the opportunity to provide additional comments relating to each of the measure categories (active travel/cycling, city centre or neighbourhood).

A sample set of feedback comments have been provided below for each of the measure categories. In addition word clouds have been produced using all the feedback comments which will provide a graphical representation of the most commonly used words by giving greater prominence to words that appear more frequently.

Active Travel/Cycling Measures:

"Please keep them and expand them and make sure they connect up properly."

"The pop-up cycle lanes were added with no regard for pedestrians or people wheeling. They were arbitrarily installed and made crossings and junctions less safe for more vulnerable people trying to move about."

"They need to be made more robust and permanent. They made a real difference to my journeys round Glasgow at the height of the pandemic, and greatly reduced the stress of interactions with other road users."

"I'm a cyclist I think they are great but the traffic does suffer at rush hours."

"These spaces are causing traffic jams and worst of all emergency services are usually caught up with the traffic and can't get passed."



Figure 4-7: Active Travel/Cycling Measures - Public Consultation Feedback Word Cloud

City Centre Interventions:

"It has been massive improvement to regain space from private motor vehicles and give it to people. We should work towards the pop-ups on high streets to better for people and business locally."

"Limited local effect. Does nothing overall. Leave pavements alone, just prevent parking in them."

"Making more space for pedestrians, wheelchair users and those with prams will make people more likely to walk local journeys. It may also help local businesses such as cafes and shops if the local environment if more pleasant and less polluted enabling people to sit outside or spend more time in the local area."

"They have been necessary for social distancing. I want to keep them though. The city is so much better if people are prioritised over cars."

"In town it would help but in urban areas it will have an impact on traffic."



Figure 4-8: City Centre Interventions - Public Consultation Feedback Word Cloud



HELP CO ROAD 23 PS JUST SEATING COMPLETE RH CLOSURES **DISTANCE** SAFE COMMENT ALREAD

Neighbourhood Interventions:

"A great feature, please expand it to other neighbourhoods in the city. Partick, Thornwood and Hyndland can definitely use it."

"It forces vehicles to use roads in a different direction which catches out pedestrians when crossing. Some vehicles also drive the wrong way, again a problem for road users. No enforcement."

"I don't think these have made any difference to be honest. I cycle in dennistoun frequently and the new one way system just confuses drivers. Putting up a blue cycle sign on a road doesn't make it magically safer or better to cycle on. Streets in areas like dennistoun and shawlands for example are so cramped with parked cars that initiatives like this don't have much affect. I agree with the principle of this project but don't think this particular aspect helped."

"They greatly enhance the local environment. Consideration should also be given to filtering Muslin St. in Bridgeton; it's used as a high-speed rat-run."

"Some of us were key workers during the pandemic and had no option but to travel and these measures added to the stress of road closures etc."



Figure 4-9: Neighbourhood Interventions – Public Consultation Feedback Word Cloud

In-Depth Analysis: Analysis of Retain and Remove Data 4.3.5 A fundamental component of the public consultation process comprised asking survey histogram charts in Figures 4-10, 4-11 and 4-12.

The retain and remove analysis results are highlighted in Figures 4-10, 4-11 and 4-12 overleaf.



participants to provide their opinion on each individual measure to obtain an overall public verdict on whether each measure should be retained or removed. The analysis was sectioned into three parts based on the type of measure implemented in each location, i.e. active travel/cycling, city centre or neighbourhood and are conveyed in separate

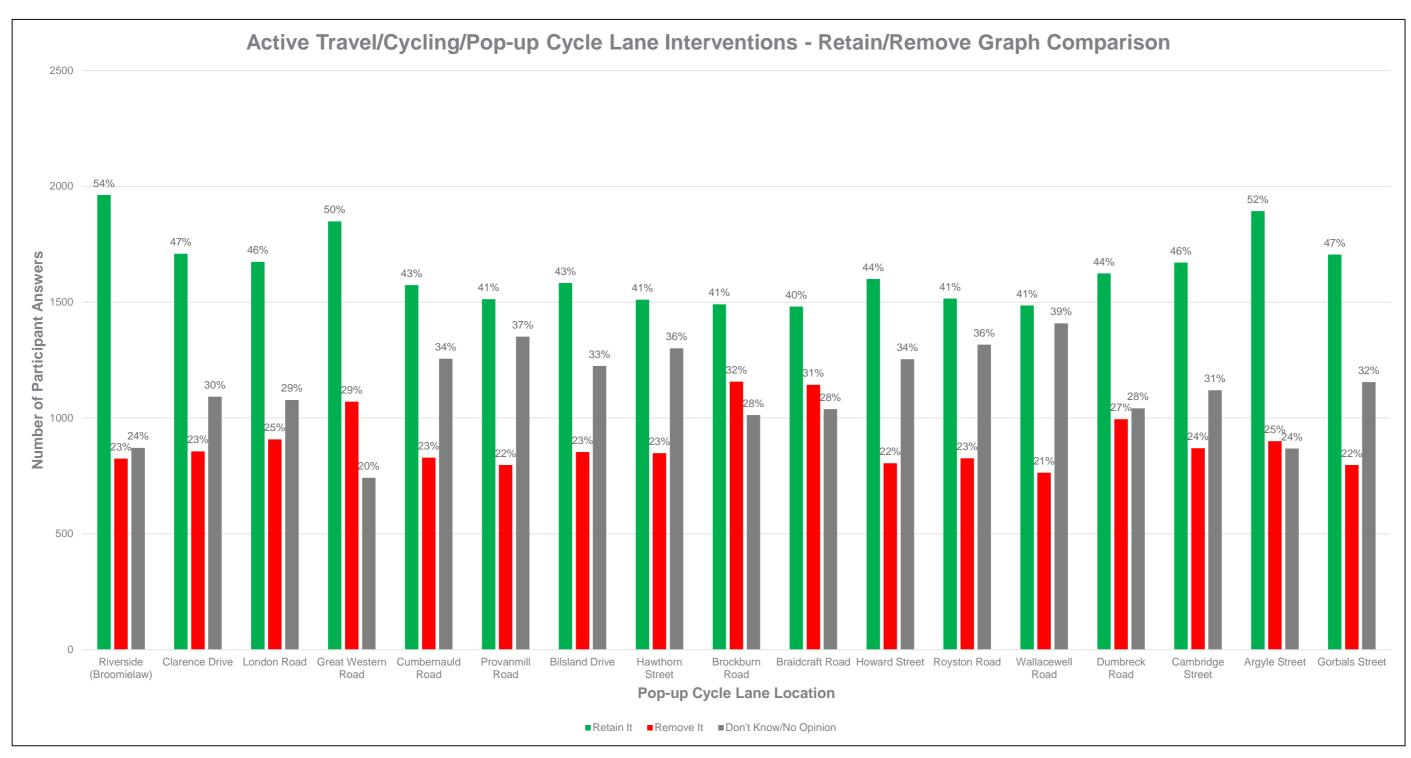


Figure 4-10: Active Travel/Cycling/Pop-up Cycle Lane Interventions - Retain and Remove data graphical comparison



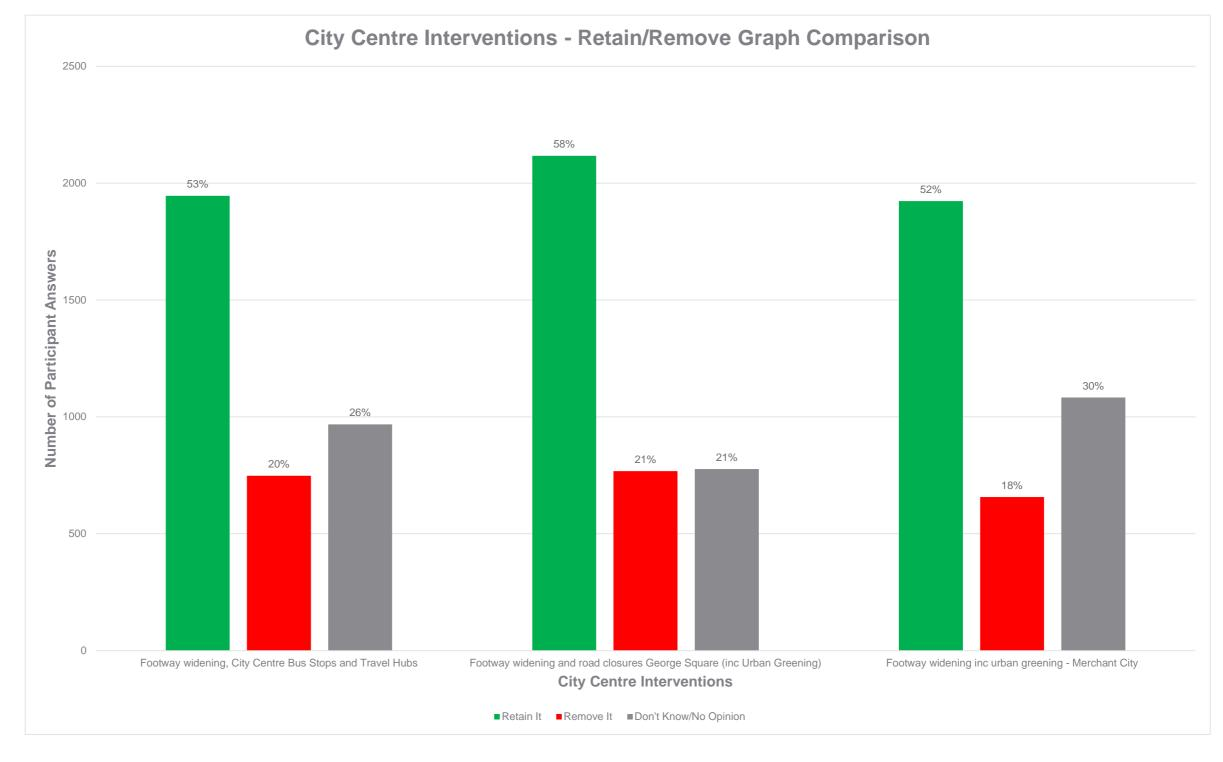
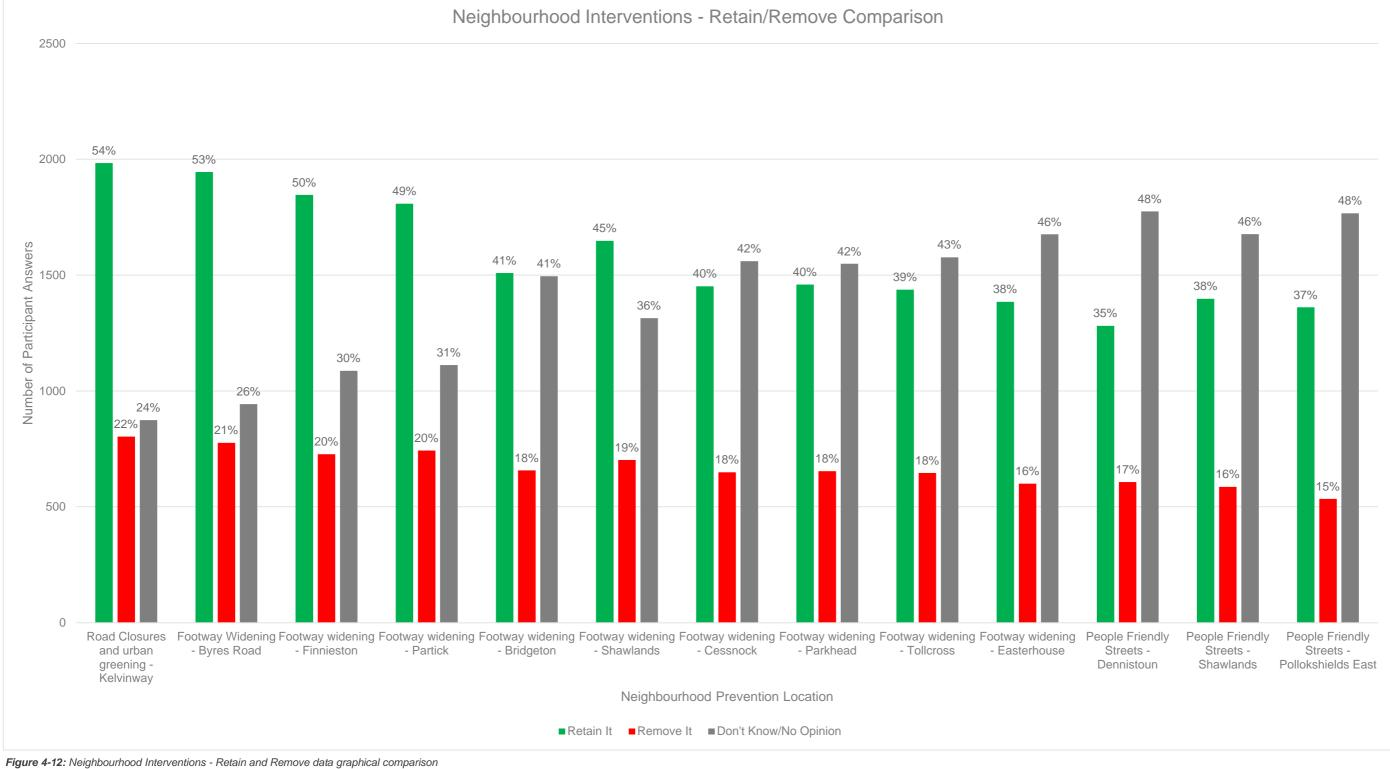


Figure 4-11: City Centre Interventions - Retain and Remove data graphical comparison







4.3.5.1 Statistical Analysis – Binomial Test

To assess the quality and validity of the retain and remove data for the relevant Spaces for People measures, a binomial statistical test was completed. The test enables a further assessment to determine whether there is a preference from the public consultation on the two response variables, whether to retain or remove the Spaces for People measures.

For all the Spaces for People measures, a greater proportion of survey participants favoured to retain the measures than remove them. This was evaluated with 95% confidence that this did not occur by chance and is statistically determinate.

The full statistical analysis can be found in Appendix C.

4.3.6 Public Consultation Assessment

The public consultation plays a significant role in the assessment of the measures and is pivotal to determining whether the associated measures should be retained or removed. The structure of the public consultation assessment criteria is based on the retain and remove data* and is outlined below:

| Overall Majority Retain | Greater number of | Greater number of | Overall Remove |
|-------------------------|--------------------|--------------------|----------------|
| | Retain than Remove | Remove than Retain | Majority |
| | | | |

Table 4-7: Public Consultation Assessment Categories

The associated public consultation assessment results are presented in Tables 4.8, 4.9 and 4.10. Within these tables the measures have been listed in descending order using the percentage difference between the retain and remove responses, therefore the interventions listed at the top of the tables represent the measures with the greatest level of public support.

| Spaces for People – Active Travel/Cycling Provision Measures | Public Consultation Assessment Result |
|---|---------------------------------------|
| Pop-up cycle lane - Riverside (Broomielaw) | 31% |
| Pop-up cycle lane - Argyle Street | 27% |
| Pop-up cycle lane - Gorbals Street | 25% |
| Pop-up cycle lane - Clarence Drive | 24% |
| Pop-up cycle lane - Cambridge Street | 22% |
| Pop-up cycle lane - Howard Street | 22% |
| Pop-up cycle lane - London Road | 21% |
| Pop-up cycle lane - Great western Road | 21% |
| Pop-up cycle lane - Cumbernauld Road | 20% |
| Pop-up cycle lane - Bilsland Drive | 20% |
| Pop-up cycle lane - Wallacewell Road | 20% |
| Pop-up cycle lane - Provanmill Road | 19% |
| Pop-up cycle lane - Hawthorn Street | 18% |
| Pop-up cycle lane - Royston Road | 18% |
| Pop-up cycle lane - Dumbreck Road | 17% |
| Pop-up cycle lane - Brockburn Road | 9% |
| Pop-up cycle lane - Braidcraft Road | 9% |

Table 4-8: Public Consultation Assessment Results of Active Travel/Cycling Provision Measures

| Spaces for People – City Centre Interventions | Public Consultation Assessment Result | | |
|---|---------------------------------------|--|--|
| Footway widening and road closures George Square (including Urban Greening) | 37% | | |
| Footway widening, including urban greening - Merchant City | 34% | | |
| Footway widening, City Centre Bus Stops and Travel Hubs | 33% | | |
| Table 4-9: Public Consultation Assessment Results of City | Centre Interventions | | |
| Spaces for People – Neighbourhood Interventions | Public Consultation Assessment Result | | |
| Road Closures and urban greening – Kelvin Way | 32% | | |
| Footway Widening - Byres Road | 32% | | |
| Footway widening - Finnieston | 30% | | |
| Footway widening - Partick | 29% | | |
| Footway widening - Shawlands | 26% | | |
| Footway widening - Bridgeton | 23% | | |
| Footway widening - Cessnock | 22% | | |
| Footway widening - Parkhead | 22% | | |
| Footway widening - Easterhouse | 22% | | |
| People Friendly Streets – Shawlands (Waverley Park) | 22% | | |
| People Friendly Streets - Pollokshields East | 22% | | |
| Footway widening - Tollcross | 21% | | |
| People Friendly Streets - Dennistoun | 18% | | |
| Table 4-10: Public Consultation Assessment Results of Neighbourhood Interventions | | | |

*The data provided by Glasgow City Council to Sweco was assessed and evaluated to initially determine the validity and appropriateness to provide an informed decision towards the assessment process. In this process, relevant data was retained for the assessment while a selection of data elements were excluded due to their irrelevance within assessment.



Overall, the retain and remove data from the public consultation showed a strong skew towards retaining all the Spaces for People measures. Within the pop-up cycle lane data, the public consultation showed two pop-up cycle lanes that had an overall majority of public favouring to retain the measures. These were Riverside (Broomielaw) and Argyle Street. The pop-up cycle lane measure at Great Western Road was close to being an overall majority (>50%) with the public consultation yielding 49.92% in favour of retaining the measure. The remainder of the results of the public consultation within the pop-up cycle lanes showed all measures had a greater proportion of responses in favour of retaining the measure than removing.

Similar to the pop-up cycle lane data, the retain and remove data from the public consultation for the city centre interventions showed the public favoured to retain all schemes. Furthermore within this cohort, all three city centre interventions had an overall majority of the public favouring to retain the measure.

Lastly, the public consultation responses associated with the neighbourhood measures continued a similar trend to the previous intevention categories with all schemes receiving a greater proportion of responses in favour of retaining the measures than removing. The responses also showed that the interventions located at Kelvin Way and Byres Road had an overall majority of public favouring to retain the measures.



4.4 Review of Cycle Count Data

The number of cyclists in Glasgow is growing following the national Covid-19 lockdown restrictions and the implementation of the Spaces for People measures. Evidence of this can be seen by analysing cycle count data from a permanent count site located on Clyde Street. A comparison of this data from July- December 2019 and July- December 2020 has been provided below in *Table 4-11*.

| | 2019 | 2020 | % Increase |
|-----|-------|--------|------------|
| Jul | 4,178 | 15,549 | 272% |
| Aug | 3,642 | 17,500 | 381% |
| Oct | 2,440 | 12,211 | 400% |
| Nov | 1,841 | 9,490 | 415% |
| Dec | 1,932 | 5,509 | 185% |

Table 4-11: Clyde Street Cycle Count Comparison for 2019 and 2020

*Note that due to localised lane closures on Clyde Street during September 2019 comparisons of both September's cycle count data have not been included.

Table 4-11 shows that every month sees an increase in 2020 compared to 2019. The increase ranges from 272% in July to 415% in November with a combined increase of 329% from July to December. The substantial increase shown by these results, supports the premise that cycling numbers in Glasgow have grown as a result of the Covid-19 pandemic. This is consistent with the key findings to national cycling data published by Transport Scotland [5].

4.4.1 Data collection process

Sustrans commissioned Streetwise Services Ltd on behalf of Glasgow City Council to complete cycle counts at the Spaces for People pop-up cycle lane locations. For the earliest installed measures, two sets of cycle counts were recorded, the first being immediately after implementation in July and November 2020 and the second after a 'bedding in' period in April 2021. Some of the remaining measures have a single set of cycle count data, which were recorded in June 2021.

Streetwise Services Ltd installed temporary cameras at each measure location in order to complete the counts. An example is shown in *Figure 4-13*. Counts were recorded over seven consecutive days between 6am and 8pm at 15-minute intervals. The data was also categorised into direction of travel.

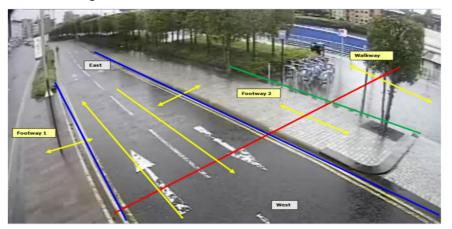


Figure 4-13: Temporary Camera Setup Example - Anderston Quay

Several of the measure locations have multiple count sites. In these cases, the counts from the measures were combined for the assessment.

4.4.2 Cycling Usage Assessment

The usage assessment compares the 7-day total count supplied by Streetwise Services Ltd for the measures which have both the 2020 and April 2021 cycle counts. This comparison identifies either an increase or decrease in cycle usage, from a point when the measures were implemented over a 6 to 10-month period, consequently providing a useful gauge of each individual measure's popularity.

The cycling usage assessment categories have been split into either a decrease or an increase, as shown below in *Table 4-12*, with the cycling usage assessment results presented in *Table 4-13*.

Due to inability to carry out a usage comparison, the measures with single set cycle count data have not been included within the cycling usage assessment, however the 7-day total cycle counts for each of these locations can be found in *Appendix D*.

| Increase since 2020 | Decrease since |
|---------------------|----------------|
| | |

Table 4-12: Usage Assessment Result Categories

| | 2020 Counts | 2021 (April) Counts | Difference | Difference % |
|--------------------|----------------|---------------------------|------------|--------------|
| Anderston Quay | 3,850 | 4,702 | 852 | 22% |
| Bilsland Drive | 689 | 929 | 240 | 35% |
| Dumbreck Road | 2,126 | 2,361 | 235 | 11% |
| Gorbals street | 5,286 | 5,234 | -52 | -1% |
| Great Western Road | 497 | 739 | 242 | 49% |
| Hawthorn Street | 626 | 740 | 114 | 18% |
| Kelvin Way | 2,391 | 2,419 | 28 | 1% |
| Langdale Street* | 251 | 269 | 18 | 7% |
| London Road | 3,486 | 3,069 | -417 | -12% |

Table 4-13: Usage Assessment Results

* Cycle count data associated with Langdale Street will be used to assess the usage for the Provanmill popup cycle lane measures.

The increases from 2020, when the Spaces for People interventions were first implemented, to 2021, after a 'bedding in' period, demonstrations that cyclists in Glasgow are continuing to benefit from the measures and therefore supports the need for retention.

Although the measures introduced on Gorbals Street and London Road have experienced a decrease in cycling numbers since implementation, it should be noted that there has been growth generally in cycling at these locations, consistent with that publicised within national cycling data. Evidence of this can be seen in cycle count data taken from 2018 on London Road, revealing a 7-day count total of 231 users in comparison to the 3,486 users taken in 2020 once Spaces for People measures were implemented.

[5] Transport.gov.scot. 2020. COVID-19: Scotland's transport and travel trends during the first six months of the pandemic. [online] Available at: https://www.transport.gov.scot/media/49017/covid-19-scotlands-transport-and-travel-trends-during-the-first-six-months-of-the-pandemic.pdf> [Accessed 9 August 2021].



e 2020

Assessment Summary & Recommendations 5

5.1 **Overall Assessment Breakdown and Summary**

The overall assessment is based upon the combination of three key components:

- The strategic assessment result;
- The public consultation assessment result and;
- The cycling usage assessment result (where applicable).

The assessment results are combined for each respective measure to generate an overall assessment result. The results of the overall assessments are the main contributing factor which will allow recommendations to be made on whether to either retain or remove each of the measures, as outlined in Section 5.3 Recommendations.

Due to the absence of cycle count data for both the neighbourhood and city centre interventions, as well as some of the active travel/cycling measures, the usage has not been assessed and will not form part of the overall assessment result for these interventions. Instead, the strategic and public consultation assessment components will contribute to the overall assessment results for those types of measures.

To generate the overall assessment result, the grading colour taken from the results of each of the three assessment components are correlated to a corresponding point score between 0-3. The grading colours and their corresponding assessment scoring are highlighted below in Table 5-1.

| Grading Colour | Corresponding Point Score |
|----------------|---------------------------|
| | 3 |
| | 2 |
| | 1 |
| | 0 |

Table 5-1: Overall Assessment Category Score Breakdown

The scores from the individual assessments have then been totalled to calculate a total overall assessment score. A score greater than 50% of the maximum possible indicates a measure that should be retained. Meanwhile, an overall assessment score less than 50% of the maximum possible indicates a measure that should be removed. The maximum possible score for the measures with a usage assessment result is 9, therefore the retention threshold is set at 5 and above (≥5). The maximum possible score for the interventions without a usage assessment is 6, with a retention threshold set at 4 and above (≥4).

The scoring system described above has then been applied to each of the measures to formulate an overall assessment score. The overall assessment results for each of the measures are summarised in Tables 5-2, 5-3 and 5-4.

It should be noted that for any measures with an overall score of 3 out of 6, further analysis will be required using external considerations to determine a clear recommendation. Refer to Section 5.2 for further details.

Due to the availability of cycle count data for the measures associated with Kelvin Way and the subsequent usage assessment, and for the ease of presenting the overall assessment results, Kelvin Way will be listed within the active travel/cycling provision tables (Tables 5-2 and 5-5).

| Spaces for People – Active Travel/Cycling Provision Measures | Strategic Assessment Result | Public Consultation Assessment Result | Usage Assessment Results | Overall Assessment Score |
|---|-----------------------------------|--|--------------------------------|--------------------------------|
| Pop-up cycle lane - Riverside (Broomielaw) | 3 | 3 | 3 | 9 |
| Pop-up cycle lane - Clarence Drive | 2 | 2 | N/A | 4 |
| Pop-up cycle lane - London Road | 3 | 2 | 0 | 5 |
| Pop-up cycle lane - Great Western Road | 2 | 2 | 3 | 7 |
| Pop-up cycle lane - Cumbernauld Road | 2 | 2 | N/A | 4 |
| Pop-up cycle lane - Provanmill Road | 2 | 2 | 3 | 7 |
| Pop-up cycle lane - Bilsland Drive | 2 | 2 | 3 | 7 |
| Pop-up cycle lane - Hawthorn Street | 2 | 2 | 3 | 7 |
| Pop-up cycle lane - Brockburn Road | 2 | 2 | N/A | 4 |
| Pop-up cycle lane - Braidcraft Road | 2 | 2 | N/A | 4 |
| Pop-up cycle lane - Howard Street | 3 | 2 | N/A | 5 |
| Pop-up cycle lane - Royston Road | 2 | 2 | N/A | 4 |
| Pop-up cycle lane - Wallacewell Road | 3 | 2 | N/A | 5 |
| Pop-up cycle lane - Dumbreck Road | 2 | 2 | 3 | 7 |
| Pop-up cycle lane - Cambridge Street | 3 | 2 | N/A | 5 |
| Pop-up cycle lane - Argyle Street | 3 | 3 | N/A | 6 |
| Pop-up cycle lane - Gorbals Street | 3 | 2 | 0 | 5 |
| Road Closures and urban greening – Kelvin Way | 3 | 3 | 3 | 9 |

Table 5-3: Overall Assessment Results - Active Travel/Cycling Provision Measures

| Spaces for People – City Centre Interventions | Strategic Assessment Result | Public Consultation Assessment Result | Overall Assessment Score |
|--|-----------------------------------|--|-----------------------------|
| Footway widening, City Centre Bus Stops and Travel Hubs | 1 | 3 | 4 |
| Footway widening and road closures George Square (including Urban Greening) | 2 | 3 | 5 |
| Footway widening, including urban greening - Merchant City | 2 | 3 | 5 |

Table 5-2: Overall Assessment Results – City Centre Interventions



| Spaces for People – Neighbourhood Interventions | Strategic Assessment Result | Public Consultation Assessment Result | Overall Assessment Score |
|--|-----------------------------------|--|-----------------------------|
| People Friendly Streets - Dennistoun | 1 | 2 | 3 |
| People Friendly Streets – Shawlands (Waverley Park) | 2 | 2 | 4 |
| People Friendly Streets - Pollokshields East | 2 | 2 | 4 |
| Footway Widening - Byres Road | 1 | 3 | 4 |
| Footway widening - Finnieston | 1 | 2 | 3 |
| Footway widening - Partick | 0 | 2 | 2 |
| Footway widening - Bridgeton | 0 | 2 | 2 |
| Footway widening - Shawlands | 0 | 2 | 2 |
| Footway widening - Cessnock | 0 | 2 | 2 |
| Footway widening - Parkhead | 0 | 2 | 2 |
| Footway widening - Tollcross | 0 | 2 | 2 |
| Footway widening - Easterhouse | 0 | 2 | 2 |

Table 5-4: Overall Assessment Results – Neighbourhood Interventions

5.2 External Considerations

As described in Section 2.3, outside factors associated with the Spaces for People interventions which are considered to cause a detrimental impact as a result of their retention have also been reviewed on a case by case basis. The information required to undertake this review has been obtained through consultation with representatives from Glasgow City Council.

There are two locations upon review of external considerations which has highlighted the potential for removal: Gordon Street (footway widening measures associated with the City Centre Bus Stops and Travel Hubs interventions) and Byres Road.

Due to the reopening of the inter-station bus services (which has been temporarily halted as a result of Covid-19) on Gordon Street, adjacent to Central Station, the current Spaces for People measures at this location are unable to be accommodated. Construction work on a public realm project on Byres Road will commence in early 2022, which will incorporate similar features to the Spaces for People measures currently in place at this location. It is therefore considered appropriate for the Spaces for People measures implemented at these two locations to be recommended for removal.

Furthermore, the measures with an overall assessment score of 3 out of 6 require further consideration to determine a clear recommendation for either removal or retention. The overall assessment results found that two measures fall into this category: Finnieston -Footway Widening and Dennistoun - Neighbourhood Interventions.

It is understood through liaison with Glasgow City Council that the Finnieston measures have received a significant level of negative feedback linked to concerns surrounding an area of controlled residential parking. It is therefore considered appropriate for the

Spaces for People measure implemented at this location to be recommended for removal.

Due to a number of refinements by Glasgow City Council to the Dennistoun People Friendly Streets measures, as a result of community feedback, it is therefore considered appropriate for the Spaces for People measure implemented at this location to be recommended for retention.

5.3 Recommendations

Following the outcomes of the overall assessment scoring and a review of external considerations, the overall recommendations to either retain or remove the relevant measures are presented in Tables 5-5, 5-6 and 5-7 using a ranking hierarchy system.

| Spaces for People – Active Travel/Cycling Provision Measures | Overall Assessment Score with Reta or Remove Recommendation | | | |
|--|--|--|--|--|
| Pop-up cycle lane - Riverside (Broomielaw) | 9 (Retain)* | | | |
| Pop-up cycle lane - Bilsland Drive | 7 (Retain)* | | | |
| Pop-up cycle lane - Hawthorn Street | 7 (Retain)* | | | |
| Pop-up cycle lane - Dumbreck Road | 7 (Retain)* | | | |
| Pop-up cycle lane - Provanmill Road | 7 (Retain)* | | | |
| Pop-up cycle lane - Great Western Road | 7 (Retain)* | | | |
| Pop-up cycle lane - Argyle Street | 6 (Retain) [#] | | | |
| Pop-up cycle lane - London Road | 5 (Retain)* | | | |
| Pop-up cycle lane - Wallacewell Road | 5 (Retain) [#] | | | |
| Pop-up cycle lane - Cambridge Street | 5 (Retain) [#] | | | |
| Pop-up cycle lane - Gorbals Street | 5 (Retain)* | | | |
| Pop-up cycle lane - Howard Street | 5 (Retain) [#] | | | |
| Pop-up cycle lane - Cumbernauld Road | 4 (Retain) [#] | | | |
| Pop-up cycle lane - Brockburn Road | 4 (Retain) [#] | | | |
| Pop-up cycle lane - Braidcraft Road | 4 (Retain)# | | | |
| Pop-up cycle lane - Royston Road | 4 (Retain)# | | | |
| Pop-up cycle lane - Clarence Drive | 4 (Retain) [#] | | | |
| Table 5-5: Overall Recommendations – Active Travel/Cycle Provision Measures | | | | |
| * Maximum assessment score of 9 # Maximum assessment score of 6 | | | | |
| Spaces for People – City Centre Interventions | Overall Assessment Score with Retain or Remove Recommendation | | | |
| Footway widening, including urban greening - Merchant City | 5 (Retain) | | | |
| Footway widening and road closures George Square (including Urban Greening) | 5 (Retain) | | | |
| Footway widening, City Centre Bus Stops and Travel Hubs | 4 (Retain)^ | | | |
| | | | | |

^ Gordon Street interventions removed due to external considerations



Table 5-6: Overall Recommendations - City Centre Interventions

| Spaces for People – Neighbourhood Interventions | Overall Assessment Score with Retain or Remove Recommendation |
|--|--|
| Road Closures & urban greening – Kelvin Way | 9 (Retain)* |
| People Friendly Streets – Shawlands (Waverley Park) | 4 (Retain) |
| People Friendly Streets - Pollokshields East | 4 (Retain) |
| People Friendly Streets - Dennistoun | 3 (Retain)≠ |
| Footway Widening - Byres Road | 4 (Remove) ⁺ |
| Footway widening - Finnieston | 3 (Remove) ⁺ |
| Footway widening - Partick | 2 (Remove) |
| Footway widening - Bridgeton | 2 (Remove) |
| Footway widening - Shawlands | 2 (Remove) |
| Footway widening - Cessnock | 2 (Remove) |
| Footway widening - Parkhead | 2 (Remove) |
| Footway widening - Tollcross | 2 (Remove) |
| Footway widening - Easterhouse | 2 (Remove) |

upon the data provided by Glasgow City Council, and other widely-available data sources from Sustrans and Transport Scotland, including the Active Travel Framework and National Walking Strategy.

Table 5-7: Overall Recommendations – Neighbourhood Interventions

* Maximum assessment score of 9

≠ Intervention retained due to external considerations

+ Intervention removed due to external considerations

The results of the overall assessment and analysis of external considerations suggest that all the Spaces for People active travel/cycling provision measures and city centre interventions (with the exception of the measures on Gordon Street) implemented by Glasgow City Council should be retained. In addition, four neighbourhood interventions at Kelvin Way, Shawlands, Pollokshields East and Dennistoun should also be considered for retention.

The retained measures should be developed into formal layouts suitable for permanent inclusion, such that they may be incorporated either as part of pre-planned future schemes or as standalone measures to help achieve Glasgow City Council's strategic plans and ambitions.

It is recommended that all retained Spaces for People measures be implemented in accordance with the relevant design standards, along with consideration of the public feedback received to data and input from disability groups.

The remainder of the Space for People neighbourhood interventions located at Partick, Bridgeton, Shawlands, Cessnock, Parkhead, Tollcross, Byres Road, Finnieston and Easterhouse, as well as the city centre interventions on Gordon Street are recommended for removal.

Consideration should also be given to the temporary removal of any infrastructure that may be seen as a hazard to pedestrians, particularly vulnerable users, during the winter months.

It should be noted that the assessments described within this report and the subsequent recommendations to either retain or remove the respective measures are based entirely



6 Conclusions

Implementing the Spaces for People measures has provided temporary infrastructure to help people complete essential journeys and exercise safely during Covid-19 by walking, cycling, and wheeling. These measures were intended to achieve physical, social distancing requirements throughout the Covid-19 pandemic while also aiding people's health and wellbeing through restored connectivity with the local community and improvements to individuals' physical and mental health. Public opinion, taken from the responses to the public consultation questionnaire, suggest that the measures implemented broadly fulfil the Spaces for People aims and objectives.

With the easing of Covid-19 restrictions and the eventual removal of social distancing requirements Glasgow City Council now have the decision to either remove or retain the Spaces for People measures.

The Spaces for People measures implemented by Glasgow City Council were assessed against three core elements: Alignment with national and local strategic aims, public opinion of whether measures should be retained or removed and usability statistics from cycle count data. These three assessment criteria were then combined to form an overall assessment result which was scored from a maximum available score of 9 for active travel/cycling measures (where full cycle count data is available) and 6 for the city centre and neighbourhood interventions, along with the remainder of the active travel/cycling measures.

The overall assessment results suggest that all the Spaces for People active travel/cycling provision measures and city centre interventions (with the exception of the measures on Gordon Street) implemented by Glasgow City Council should be retained as permanent features. In addition, four neighbourhood interventions at Kelvin Way, Shawlands, Pollokshields East and Dennistoun should also be retained as permanent features.



Appendix A – Strategic Cycle Network





Appendix B – Public Consultation Survey Questionnaire

SPACES FOR PEOPLE QUESTIONNAIRE

Glasgow City Council has introduced a variety of changes on roads and footways across the city through the Scottish Government's Spaces for People Programme, which aims to supports public health by providing additional space for physical distancing while undertaking essential journeys or exercise during the COVID-19 pandemic. Further information can be found here.

The purpose of this survey is to allow you to inform the Council about how you have used these spaces, provide feedback on them and tell us if you would like any other measures introduced to become permanent.

If you are under 16, you should seek a parent or guardians' permission to complete the survey.

It is estimated to take 5 mins to complete the survey. Some additional questions may appear based on your answers.

Data Protection

We may share your response with carefully selected third party suppliers (data processors) working on our behalf. Glasgow City Council is committed to protecting your privacy and personal data, working in full compliance with Data Protection legislation. Your answers will be used to produce (anonymous) statistical information. For more information click here.

COVID-19

We appreciate that the Covid-19 restrictions and changes to life in recent months may affect your response but please base your answers on your current behaviours and attitudes (in the past 6 weeks).

1. Who Are You?

Please tell us who are you responding to this survey on behalf of:

| Myself |
|--|
| Local Small Business |
| Interested Group – community group/community council |
| Interested Group – walking group |
| Interested Group – cycling group |
| Disability Group |
| Lage Business |

2. The following section relates to the Spaces for People Project as a whole. Please provide your opinions thinking about the whole project.

How do you feel about the Spaces for People Project 3.

Give us your opinion

Thinking about the work that has been carried out please indicate whether you agree or disagree with the following statements

| | Strongly Agree | Agree | Neither agree/nor disagree | Dis |
|--|-------------------|-------|----------------------------------|-----|
| Made Glasgow greener | | | | |
| Made Glasgow easier to move around. | | | | |
| Reduce the level of vehicle traffic | | | | |
| Reduced Journey times | | | | |
| Increased space for pedestrians | | | | |
| Enable social distancing | | | | |
| Increased space for active travel | | | | |
| Improved safety for vulnerable road users | | | | |
| Helped Businesses | | | | |

5. Supporting Public Health*

4. Spaces for People has:

Do you agree with the following statement:

Spaces for People programme has supported public health (exercise / physical distancing) during the pandemic.



| lisagree | Strongly Disagree |
|----------|----------------------|
| | |
| | |
| | |
| | |
| | |
| | |
| | |
| | |
| | |
| | |
| | |

| Strongly | Disagree | Neutral | Agree | Strongly agree |
|----------|----------|---------|-------|----------------|
| disagree | - | | - | |
| | | | | |

6. Benefits for Glasgow*

Do you agree with the following statement: Overall the spaces for people programme has been a benefit for Glasgow.

| Strongly disagree | Disagree | Neutral | Agree | Strongly agree |
|----------------------|----------|---------|-------|----------------|
| | | | | |

- 7. The City Council are considering whether some of the Space for People measures should be made permanent and we would welcome your views on these individual projects.
- 8. Pop Up Cycle Lanes
- 9. Please tell us which of the pop up lanes you would like to keep or remove.

| | Retain it | Remove it | Don't know / No opinion |
|---------------------|-----------|-----------|----------------------------|
| Pop-up cycle lane – | | | |
| Riverside | | | |
| (Broomielaw) | | | |
| Pop-up cycle lane – | | | |
| Clarence Drive | | | |
| Pop-up Cycle Lane – | | | |
| London Road | | | |
| Pop-up cycle lane – | | | |
| Great Western Road | | | |
| Pop-up cycle lane – | | | |
| Cumbernauld Road | | | |
| Pop-up cycle lane | | | |
| Provanmill Road | | | |
| Pop-up cycle lane – | | | |
| Bilsland Drive | | | |
| Pop-up cycle lane – | | | |
| Hawthorn Street | | | |
| Pop-up cycle lane – | | | |
| Brockburn Road | | | |
| Pop-up cycle lane – | | | |
| Braidcraft Road | | | |
| Pop-up cycle lane – | | | |
| Howard Street | | | |
| Pop-up cycle lane – | | | |
| Royston Road | | | |
| Pop-up cycle lane – | | | |
| Wallacewell Road | | | |

| | Retain it | Remove it |
|---------------------|-----------|-----------|
| Pop-up cycle lane – | | |
| Dumbreck Road | | |
| Pop-up cycle lane – | | |
| Cambridge Street | | |
| Pop-up cycle lane – | | |
| Argyle Street | | |
| Pop-up cycle lane – | | |
| Gorbals Street | | |

10. If you have used any of these Pop-Up routes please tell us whey you were using them. Select as many as are applicable

| Local Resident | Commuting | Shopping / Business |
|----------------|------------------|---------------------|
| | | |
| Leisure | School Education | |
| | | |
| Other | | |

11. Have these Pop-Up cycle lanes made essential journeys during the pandemic safer and easier?

| | | | - | |
|----------|----------|---------|-------|----------------|
| Strongly | Disagree | Neutral | Agree | Strongly agree |
| disagree | | | | |
| | | | | |

12. If you would like to provide further comments on the pop-up lanes please se the space below

| 13. | Footway widening and City Centre |
|-----|---|
| 14. | Please tell us which of these Footway widening / City Centre m keep or remove. |



| Don't know / No opinion |
|----------------------------|
| |
| |
| |
| |

neasures you would like to

| | Retai | in it | Remove it | Don't know / opinion | No |
|--|--------------------|--------------|----------------------------|-------------------------|------|
| Footway widening | r Ir | | | | |
| City Centre Bus Sto | ops | | | | |
| and Travel Hubs | | | | | |
| Footway widening | | | | | |
| and road closures | | | | | |
| George Square (in | c | | | | |
| Urban Greening) | | | | | |
| Road closures and | | | | | |
| urban greening - | | | | | |
| Kelvinway | | | | | |
| Footway Widening | g | | | | |
| Byres Road | | | | | |
| Footway Widening | g - | | | | |
| Finnieston | | | | | |
| Footway Widening | g - | | | | |
| Partick | | | | | |
| Footway Widening | g- | | | | |
| Bridgeton | | | | | |
| Footway Widening | 3- | | | | |
| Shawlands | | | | | |
| Footway Widening | g - | | | | |
| Cessnock | | | | | |
| Footway Widening | g - | | | | |
| Parkhead | | | | | |
| Footway Widening | g - | | | | |
| Tollcross | | | | | |
| Footway Widening | g - | | | | |
| Easterhouse | | | | | |
| Footway Widening | 1 | | | | |
| <u>urban</u> greening – | | | | | |
| Merchant City | | | | | |
| Footway Widening Easterhouse Footway <u>Widening</u> <u>urban</u> greening – Merchant City | iy of the addition | al spaces me | entioned <u>above</u> plea | se tell us why | |
| | | | | | |
| Local Residen | t Comm | uting | Shopping / Busi | ness | |
| Lainuna | Cohool | Education | | | |
| Leisure | School | Education | I naven t us | sed the space | |
| Other | | | | | |
| | | | | | |
| Do you feel the add luring the pandem | | space and ro | ad closures have en | abled social dista | ncin |
| | | | | | |
| Strongly | Disagree | Moute | al Agroo | Strongly | are |
| Strongly disagree | Disagree | Neutr | al Agree | Strongly a | agre |

| 17. | | If you would like to provide comment more on the foot use the space below. | | | | |
|-----|--|---|----------------|------------------|------------|--|
| | | | | | | |
| | | | | | | |
| | Please input 1,00 | 0 chi | aracters at mo | st | | |
| 18. | | | | | | |
| 10. | Low Traffic Neighb | ourr | ioous | | | |
| 19. | Please tell us whic remove. | h of | these Low Tra | ffic Neigh | bourhoo | |
| | | | Retain | it | Re | |
| | Low Traffic | | | | | |
| | Neighbourhood – Dennistoun | | | | | |
| | Low Traffic | | | | | |
| | Neighbourhood - | | | | | |
| | Shawlands | | | | | |
| | Low Traffic | | | | | |
| | Neighbourhood – | | | | | |
| | Pollokshields East | | | | | |
| 20. | lf <u>you have</u> travel Select as many as a | | | Low Traff | ic Neight | |
| | Local Resider | nt | Commu | ting | Sh | |
| | | | | | | |
| | Leisure | | School E | ducation | | |
| | Other | | | | | |
| | | | | | | |
| 21. | Have these Low Tr | affic | Neighbourho | ods <u>enabl</u> | e social d | |
| | Strongly | | Disagree | Neu | tral | |
| | disagree | | | | | |
| | | | | | | |
| 22. | If you would like to use the space belo | - | vide addition | al comme | nts on th | |
| | | | | | | |
| | | | | | | |
| | | | | | | |



ootway widening / road <u>closures</u> please

ood Schemes you would like to keep or

| Remove it | Don't know / No |
|-----------|-----------------|
| | opinion |
| | |
| | |
| | |
| | |
| | |
| | |
| | |
| | |
| | |

ghbourhoods please tell us why.

Shopping / Business

al distancing during the pandemic?

| Agree | Strongly agree |
|-------|----------------|
| | |

the Low traffic Neighbourhoods please

Please input 1,000 characters at most.

23. The next section is all about how you travelled before and during the pandemic.

24. How did you normally travel? - Before the Pandemic.

Thinking about the measures you said that you have used. Please tell us what your most frequently travel mode in or through these areas was BEFORE the pandemic. (please scroll right using the grey bar below the table to view all options.

| | Private car / | Walk | Cycle | Wheeling | Public | Didn't |
|----------------|---------------|------|-------|----------|-----------|--------|
| | Motorcycle | | | | Transport | Travel |
| Pop-up cycle | | | | | | |
| lanes | | | | | | |
| City Centre / | | | | | | |
| road closures | | | | | | |
| Low Traffic | | | | | | |
| Neighbourhoods | | | | | | |

25. Travel Behaviour

26. How did you normally travel? – Before the Pandemic.

Again thinking about the measures you have said that you use. Please tell us what your most frequent travel mode in these areas is now.

(Please scroll right using the grey bar below the table to view all options)

| | Private car / Motorcycle | Walk | Cycle | Wheeling | Public Transport inc taxi | Didn't Travel in these spaces |
|----------------|-----------------------------|------|-------|----------|---------------------------------|--|
| Pop-up cycle | | | | | | - |
| lanes | | | | | | |
| City Centre / | | | | | | |
| road closures | | | | | | |
| Low Traffic | | | | | | |
| Neighbourhoods | | | | | | |

27. Changes to the way you travel.

Reflecting on your responses to the previous 2 questions, if your travel mode changed how likely are you to keep the new change?

| Going back to the previous mode of travel | Don't know | Staying with the new mode of travel |
|--|------------|--|
| | | |

28.

| Not at all | Not much | Neutral | Yes, a little | Yes, a lot | |
|---|--|--|--------------------|-----------------|--|
| | | | | | |
| | | | | | |
| | | | | | |
| at would enco | urage you to walk o | or cycle more? | | | |
| | ad availa la sa a | | | | |
| | ed cycle lanes | | | | |
| Improved route signing More bike bire locations | | | | | |
| More bike hire locations Better footway surfaces | | | | | |
| | | n karbr | | | |
| Other | l accessibility eg dro | p kerbs | | | |
| other | | | | | |
| olic Transport | | | | | |
| | litelete og av bligt | | | | |
| | likely to use public t | | | | |
| | e likely to use public | | | | |
| | des haven't change | d | | | |
| Don't kno | ow / No opinion | | | | |
| v are vou less l | ikely to use public t | transport now? | | | |
| , , | | | | | |
| | about physical dista | Concern about physical distancing from other passengers Reduced passenger capacity / unable to board bus, train, subway | | | |
| Concerna | | | | | |
| Concern a Reduced | | | | | |
| Concern a Reduced Reduced | passenger capacity | / unable to board | | | |
| Concern a Reduced Reduced | passenger capacity service frequency | / unable to board | | | |
| Concern a Reduced Reduced Reduced | passenger capacity service frequency | / unable to board | | | |
| Concern a Reduced Reduced Reduced Other | passenger capacity service frequency need eg working fro | / unable to board | | hich you have 1 | |
| Concern a Reduced Reduced Reduced Other you have any f | passenger capacity service frequency need eg working fro | / unable to board om home bout the Spaces f | bus, train, subway | hich you have r | |
| Concern a Reduced Reduced Reduced Other you have any f | passenger capacity service frequency need eg working fro urther comments a | / unable to board om home bout the Spaces f | bus, train, subway | hich you have r | |
| Concern a Reduced Reduced Reduced Other you have any f | passenger capacity service frequency need eg working fro urther comments a | / unable to board om home bout the Spaces f | bus, train, subway | hich you have r | |
| Concern a Reduced Reduced Reduced Other you have any f | passenger capacity service frequency need eg working fro urther comments a | / unable to board om home bout the Spaces f | bus, train, subway | hich you have r | |
| Concern a Reduced Reduced Reduced Other you have any f | passenger capacity service frequency need eg working fro urther comments a | / unable to board om home bout the Spaces f | bus, train, subway | hich you have r | |
| Concern a Reduced Reduced Reduced Other you have any f | passenger capacity service frequency need eg working fro urther comments a | / unable to board om home bout the Spaces f | bus, train, subway | hich you have r | |
| Concern a Reduced Reduced Reduced Other you have any f | passenger capacity service frequency need eg working fro urther comments a | / unable to board om home bout the Spaces f | bus, train, subway | hich you have r | |
| Concern a Reduced Reduced Reduced Other you have any f | passenger capacity service frequency need eg working fro urther comments a | / unable to board om home bout the Spaces f | bus, train, subway | hich you have i | |
| Concern a Reduced Reduced Reduced Other you have any f | passenger capacity service frequency need eg working fro urther comments a | / unable to board om home bout the Spaces f | bus, train, subway | hich you have i | |
| Concern a Reduced Reduced Other you have any f | passenger capacity service frequency need eg working fro urther comments a | / unable to board om home bout the Spaces f | bus, train, subway | hich you have i | |
| Concern a Reduced Reduced Other you have any f | passenger capacity service frequency need eg working fro urther comments a earlier in this surve | / unable to board om home bout the Spaces f | bus, train, subway | hich you have i | |
| Concern a Reduced Reduced Other you have any f eady provided of out You | passenger capacity service frequency need eg working fro urther comments a earlier in this surve | / unable to board om home bout the Spaces f | bus, train, subway | hich you have i | |
| Concern a Reduced Reduced Other you have any f eady provided o | passenger capacity service frequency need eg working fro urther comments a earlier in this surve | / unable to board om home bout the Spaces f | bus, train, subway | hich you have i | |

29.

| ot at all | Not much | Neutral | Yes, a little | Yes, a lot | | |
|--|---|-------------------|----------------------|---------------|--|--|
| | | | | | | |
| | | | | | | |
| | | _ | | | | |
| it would encou | irage you to walk o | r cycle more? | | | | |
| Segregate | d cycle lanes | | | | | |
| Segregated cycle lanes Improved route signing | | | | | | |
| More bike hire locations | | | | | | |
| | Better footway surfaces | | | | | |
| | accessibility eg dro | n kerbs | | | | |
| Other | accessioney SE and | p Kerbs | | | | |
| | | | | | | |
| | ikely to use public t likely to use public | | | | | |
| | | | | | | |
| | des haven't change | | | | | |
| | w / No opinion | u | | | | |
| DOITCKIN | | | | | | |
| y are you less l | ikely to use public t | ransport now? | | | | |
| | | - | | | | |
| Concern a | bout physical dista | ncing from other | passengers | | | |
| | passenger capacity | / unable to board | bus, train, subway | | | |
| Reduced service frequency | | | | | | |
| Reduced | need eg working fro | om home | | | | |
| | | | | | | |
| | - | | | | | |
| Reduced Other | | | | | | |
| Reduced Other you have any fr | | | or People project wi | hich you have | | |
| Reduced Other you have any fr | urther comments a earlier in this survey | | or People project wi | hich you have | | |
| Reduced Other you have any fr | | | or People project wi | hich you have | | |
| Reduced Other you have any fr | | | or People project wi | hich you have | | |
| Reduced Other you have any fr | | | or People project wi | hich you have | | |
| Reduced Other you have any fr | | | or People project wi | hich you have | | |
| Reduced Other you have any fr | | | or People project wi | hich you have | | |
| Reduced Other you have any fr | | | or People project wi | hich you have | | |
| Reduced Other you have any fr | | | or People project wi | hich you have | | |
| Reduced Other you have any fr | | | or People project wi | hich you have | | |
| Reduced Other you have any fi eady provided e | earlier in this survey | | or People project wl | hich you have | | |
| Reduced Other you have any fr eady provided e | earlier in this survey | | or People project wi | hich you have | | |
| Reduced of Other you have any fo ady provided of out You us a little more | earlier in this survey | | or People project w | hich you have | | |
| Reduced Other you have any fr eady provided e | earlier in this survey | | or People project w | hich you have | | |

30.

| lot at all | Not much | Neutral | Yes, a little | Yes, a lot | | | |
|------------------------------------|---|-------------------|---------------------------------------|---------------|--|--|--|
| | | | , , , , , , , , , , , , , , , , , , , | | | | |
| | | | | | | | |
| | | | | | | | |
| at would encou | irage you to walk o | r cycle more? | | | | | |
| Segregate | d cycle lanes | | | | | | |
| | Segregated cycle lanes Improved route signing | | | | | | |
| More bike hire locations | | | | | | | |
| | tway surfaces | | | | | | |
| | accessibility eg dro | n kerbs | | | | | |
| Other | accessioner SE and | p iterios | | | | | |
| | | | | | | | |
| _ | ikely to use public t | | | | | | |
| | | | | | | | |
| | e likely to use public des haven't change | | | | | | |
| | w / No opinion | u | | | | | |
| DOILTUND | w/ No opinion | | | | | | |
| w are vou less li | kely to use public t | ransport now? | | | | | |
| | , , | | | | | | |
| Concern a | bout physical dista | ncing from other | passengers | | | | |
| Reduced | passenger capacity, | / unable to board | bus, train, subway | | | | |
| Reduced s | service frequency | | | | | | |
| Reduced | need eg working fro | m home | | | | | |
| Other | | | | | | | |
| | | | | | | | |
| • | urther comments a | | D!!!!!!- | | | | |
| you have any f | arener commento a | bout the Spaces f | or People project wi | nich you have | | | |
| | arlier in this survey | | or People project Wi | nich you have | | | |
| | | | or People project wi | nich you have | | | |
| | | | or People project wi | nich you have | | | |
| | | | or People project wi | nich you have | | | |
| you have any fi eady provided e | | | or People project W | nich you have | | | |
| | | | or People project W | nich you have | | | |
| | | | or People project W | nich you havε | | | |
| | | | or People project W | nich you have | | | |
| | | | or People project W | nich you have | | | |
| eady provided e | arlier in this survey | | or People project W | nich you have | | | |
| eady provided e out You | arlier in this survey | | or People project W | nich you have | | | |
| eady provided e | arlier in this survey | | or People project W | nich you have | | | |

31.

| | Concern about physical distance |
|--|---------------------------------|
| | Reduced passenger capacity / u |
| | Reduced service frequency |
| | Reduced need eg working from |
| | Other |

32.

33.

34.



| Female | | | | |
|--|----------------------------|-------------|---|----------|
| Prefer not to | o say | | | |
| Other | | | | |
| ge• Vhich age group ar | re you in? | | | |
| 16-24 | | | | |
| 25-34 | | | | |
| 35-44 | | | | |
| 45-54 | | | | |
| 55-64 | | | | |
| 65+ | | | | |
| Prefer not to | o say | | | |
| o you <u>consider yo</u> | <u>ourself</u> to have a d | lisability? | | |
| o you <u>consider yo</u> Yes No Prefer not to lease tell us more | o say | | | |
| Yes No Prefer not to | o say | | g | Learning |
| Yes No Prefer not to lease tell us more | o say about your disab | bility | g | Learning |
| Yes No Prefer not to lease tell us more Visual Other | o say about your disat | bility | | |

40. Location

Tio help us understand where people responding to this consultation are based, please can you tell us the first part of your, or your business/organisation/groups postcode? (eg G33 / . G41).

41. Groups and Businesses

42. Group/Business Name

Please provide the name of the group or business who you are responding on behalf of:

43. How big is your group?*

Please indicate how big your group is / how many people's views you are representing with this response?

| Up to 10 people | |
|-----------------|--|
| Up to 20 people | |
| Up to 30 people | |
| Up to 40 people | |
| Up to 50 people | |
| Over 50 people | |

44. Business

Please indicate whether you feel the spaces for people has had a positive or negative impact on your business?

| Very Positive |
|-----------------------------|
| Positive |
| Neither Positive / Negative |
| Negative |
| Very Negative |

45. Further Comments

If you have any other comments about how the Spaces for People project has impacted your business, please use the space below to provide this:

Please input 500 characters at most



Appendix C – Statistical Analysis of Retain and Remove Data

The retain and remove data from the public consultation met the requirements to satisfy the plausibility of the assumptions for the binomial test. These are highlighted below:

- An ordinal dichotomous response variable (to retain or to remove).
- The outcome of the specified testing results in a *success* variable (to retain the measure) and a *failure* variable (to remove the measure).
- The probability of success remains constant throughout the duration of the testing procedure, where the survey participants had a constant choice of either to retain or remove the measure within the survey from those who answered to retain or remove the scheme.
- All the survey participants involved in the survey completed their results independently and the results of such survey participant did not affect the results of another participant's survey answers.
- The data collection method represented the population based on the wide marketing activity and inclusivity of the survey.

This was based on a hypothesised value and was theoretically outlined to be a pre-specified proportion of 0.5 based on the assumption of *equal chance* of the public choosing either answer (retain or remove).

The binomial test with the Clopper-Pearson 95% confidence interval was completed for each retain and remove data set from the public consultation for each Spaces for People measure to determine, with statistical significance, if a greater proportion of survey participants were in favour of retaining (to retain) the measures than to remove (to remove). For all the Spaces for People measures, a greater proportion of survey participants favoured to retain the measures than remove them. Within this, the Clopper-Pearson 95% confidence interval indicated a confidence level that potential survey participants in the population represented the same indication that a greater proportion favoured to retain the measures. The outcome of this application showed that similarly, the potential population would have a greater proportion (>50%) that favour to retain the schemes.

For all the Spaces for People measures, a greater proportion of survey participants favoured to retain the measures than remove them. Within this, the Clopper-Pearson 95% confidence interval indicated a confidence level that potential survey participants in the population represented the same indication that a greater proportion favoured to retain the measures. The outcome of this application showed that similarly, the potential population would have a greater proportion (>50%) that favour to retain the schemes.

Despite this, there were two measures which displayed lower confidence intervals than others, albeit still satisfying the threshold for a greater proportion. These measures were pop-up cycle lanes at Braidcraft Road and Brockburn Road. To summarise the analysis, the results of the binomial test for Brockburn Road is provided as an example.

Null Hypothesis (H₀): Survey r split ; $p \ge 0.05$

Alternative Hypothesis (H_a): So 50% split ; p < 0.05

| 1 The categories defined by Pop-up cycle lane - | | |
|--|------|-----------------------------------|
| Brockburn One- Sample Road = Sample Retain it Binomial and Test Remove it occur with probabilities .500 and .500. .500. | .000 | Reject the null hypothesis. |

Asymptotic significances are displayed. The significance level is .050.

The figure above shows the Hypothesis Test Summary table and provides the level of statistical significance. The p-value output is p=0.000 which means the binomial test is statistically significant p<0.05 and therefore we can reject the null hypothesis and accept the alternative hypothesis that the survey results do differ from expected 50% split. In this case, the proportion is likely to be greater towards the option to retain.

| Total N | 2709 |
|--------------------------------|----------|
| Test Statistic | 1510.000 |
| Standard Error | 26.024 |
| Standardized Test Statistic | 5.956 |
| Asymptotic Sig.(2-sided test) | .000 |

The figure above provides an extension on the hypothesis test summary and shows the total number of valid retain and remove participant answers used for the binomial test. The sample size was 2,709 and in which, 1,510 was the test statistic which shows the number of participants who expressed their opinion to retain the scheme.



Null Hypothesis (H₀): Survey results do not differ from expected 50%

Alternative Hypothesis (Ha): Survey results do differ from expected

Pop-up Cycle Lane - Argyle Street

| | Null Hypothesis | Test | Sig. | Decision |
|---|--|------------------------------------|------|-----------------------------------|
| 1 | The categories defined by Pop-up cycle lane - Argyle Street = Retain it and Remove it occur with probabilities .500 and .500. | One- Sample Binomial Test | .000 | Reject the null hypothesis. |

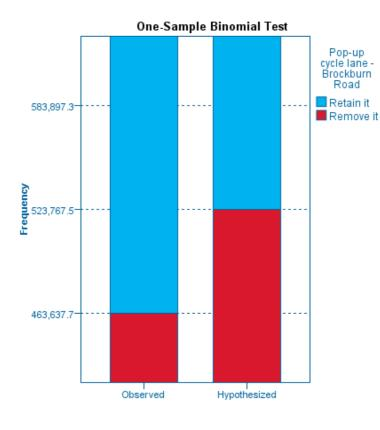
Asymptotic significances are displayed. The significance level is .050.

| Total N |
|--------------------------------|
| Test Statistic |
| Standard Error |
| Standardized Test Statistic |
| Asymptotic Sig.(2-sided test) |

| | | | 95.0% Confid | ence Interval |
|---|--|----------|--------------|---------------|
| Confidence Interval Type | Parameter | Estimate | Lower | Upper |
| One-Sample Binomial Success Rate (Clopper-Pearson) | Probability(Pop-up cycle lane - Argyle Street=Retain it). | .668 | .650 | .685 |

| | | | 95.0% Confid | ence Interval |
|---|---|----------|--------------|---------------|
| Confidence Interval Type | Parameter | Estimate | Lower | Upper |
| One-Sample Binomial Success Rate (Clopper-Pearson) | Probability(Pop-up cycle lane - Brockburn Road=Retain it). | .557 | .538 | .576 |

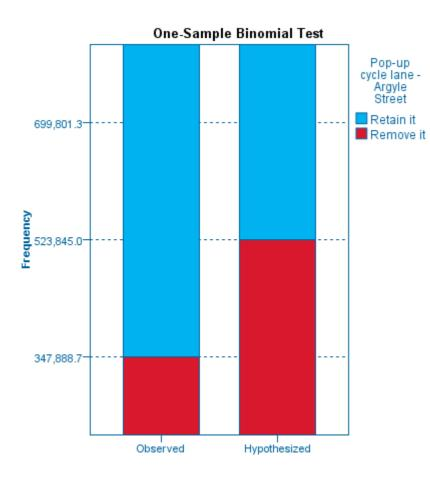
The Confidence Interval Summary table above in shows the summary of the one-sample binomial success rate (Clopper-Pearson 95% confidence interval). The estimate of the proportion of the population shows a value of 0.557 which conveys that 55.7% of all potential survey participants favour to retain the pop-up cycle lane at Brockburn Road with a confidence interval of 95%. Thus, of the potential customers and factoring in the 95% confidence interval, the proportion of the potential survey participants favouring to retain the pop-up cycle lane at Brockburn Road could plausibly be as low as 53.8% and as high as 57.6%.





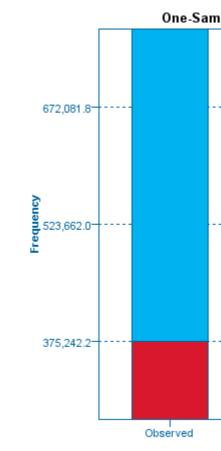
One-Sample Binomial Test Summary

| 2864 |
|----------|
| 1913.000 |
| 26.758 |
| 17.957 |
| .000 |



Total N Test Statistic Standard Error Standardized Test Statistic Asymptotic Sig.(2-sided test)

| Confidence Interval Summary | | | | |
|---|---|----------|--------------|----------------|
| | | | 95.0% Confid | lence Interval |
| Confidence Interval Type | Parameter | Estimate | Lower | Upper |
| One-Sample Binomial Success Rate (Clopper-Pearson) | Probability(Pop-up cycle lane - Bilsland Drive=Retain it). | .642 | .623 | .661 |



Asymptotic significances are displayed. The significance level is .050.

Pop-up Cycle Lane - Bilsland Road

| | Null Hypothesis | Test | Sig. | Decision |
|---|---|------------------------------------|------|-----------------------------------|
| 1 | The categories defined by Pop-up cycle lane - Bilsland Drive = Retain it and Remove it occur with probabilities .500 and .500. | One- Sample Binomial Test | .000 | Reject the null hypothesis. |

Glasgow City Council - Spaces for People, Project Review & Assessment Report 203647-SWE-ATT-S7-R-D-0001 Rev.: [3], 21/07/2021



One-Sample Binomial Test Summary

| 2498 |
|----------|
| 1603.000 |
| 24.990 |
| 14.146 |
| .000 |

One-Sample Binomial Test

| | Pop-up cycle lane - Bilsland Drive Retain it Remove it |
|--------------|---|
| | |
| | |
| Hypothesized | |

Hypothesized

Pop-up Cycle Lane - Braidcraft Road

| | Null Hypothesis | Test | Sig. | Decision |
|---|--|------------------------------------|------|-----------------------------------|
| 1 | The categories defined by Pop - up cycle lane - Braidcraft Road = Retain it and Remove it occur with probabilities .500 and .500. | One- Sample Binomial Test | .000 | Reject the null hypothesis. |

Asymptotic significances are displayed. The significance level is .050.

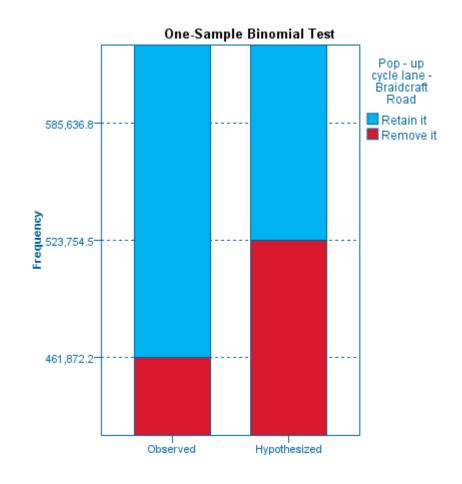
- -

One-Sample Binomial Test Summary

| Total N | 2683 |
|--------------------------------|----------|
| Test Statistic | 1500.000 |
| Standard Error | 25.899 |
| Standardized Test Statistic | 6.101 |
| Asymptotic Sig.(2-sided test) | .000 |

Confidence Interval Summary

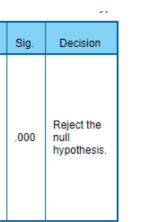
| | | | 95.0% Confidence Interval | |
|---|--|----------|---------------------------|-------|
| Confidence Interval Type | Parameter | Estimate | Lower | Upper |
| One-Sample Binomial Success Rate (Clopper-Pearson) | Probability(Pop - up cycle lane - Braidcraft Road=Retain it). | .559 | .540 | .578 |



Footway Widening - Bridgeton

| | Null Hypothesis | Test |
|-----|--|------------------------------------|
| 1 | The categories defined by Footway widening - Bridgeton = Retain it and Remove it occur with probabilities .500 and .500. | One- Sample Binomial Test |
| Acv | mototic significa | nces are d |

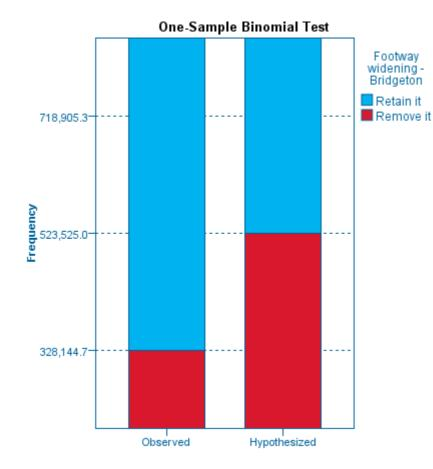




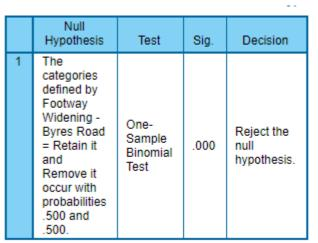
| Total N | 2224 |
|--------------------------------|----------|
| Test Statistic | 1527.000 |
| Standard Error | 23.580 |
| Standardized Test Statistic | 17.579 |
| Asymptotic Sig.(2-sided test) | .000 |

Confidence Interval Summary

| | | | 95.0% Confidence Interv | |
|---|---|----------|-------------------------|-------|
| Confidence Interval Type | Parameter | Estimate | Lower | Upper |
| One-Sample Binomial Success Rate (Clopper-Pearson) | Probability(Footway widening - Bridgeton=Retain it). | .687 | .667 | .706 |



Footway Widening - Byres Road



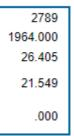
Asymptotic significances are displayed. The significance level is .050.

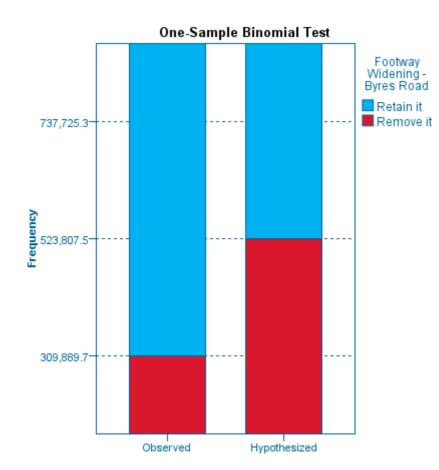
One-Sample Binomial Test Summary

| Total N | |
|--------------------------------|--|
| Test Statistic | |
| Standard Error | |
| Standardized Test Statistic | |
| Asymptotic Sig.(2-sided test) | |

| | | | 95.0% Confidence Interval | |
|---|--|----------|---------------------------|-------|
| Confidence Interval Type | Parameter | Estimate | Lower | Upper |
| One-Sample Binomial Success Rate (Clopper-Pearson) | Probability(Footway Widening - Byres Road=Retain it). | .704 | .687 | .721 |



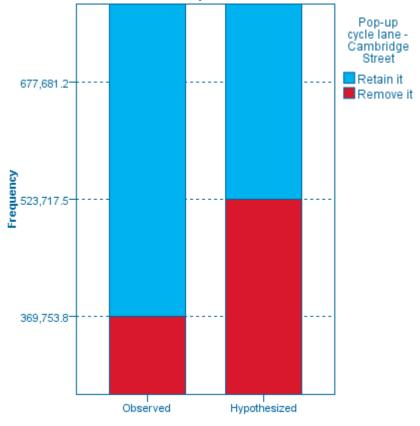




| Total N | |
|--------------------------------|--|
| Test Statistic | |
| Standard Error | |
| Standardized Test Statistic | |
| Asymptotic Sig.(2-sided test) | |

| | | | 95.0% Confid | ence Interval |
|---|---|----------|--------------|---------------|
| Confidence Interval Type | Parameter | Estimate | Lower | Upper |
| One-Sample Binomial Success Rate (Clopper-Pearson) | Probability(Pop-up cycle lane - Cambridge Street=Retain it). | .647 | .628 | .665 |

One-Sample Binomial Test

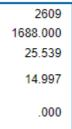


Pop-up Cycle Lane - Cambridge Street

| | Null Hypothesis | Test | Sig. | Decision |
|---|---|------------------------------------|------|-----------------------------------|
| 1 | The categories defined by Pop-up cycle lane - Cambridge Street = Retain it and Remove it occur with probabilities .500 and .500. | One- Sample Binomial Test | .000 | Reject the null hypothesis. |

Asymptotic significances are displayed. The significance level is .050.





Footway Widening - Cessnock

| | Null Hypothesis | Test | Sig. | Decision |
|---|---|------------------------------------|------|-----------------------------------|
| 1 | The categories defined by Footway widening - Cessnock = Retain it and Remove it occur with probabilities .500 and .500. | One- Sample Binomial Test | .000 | Reject the null hypothesis. |

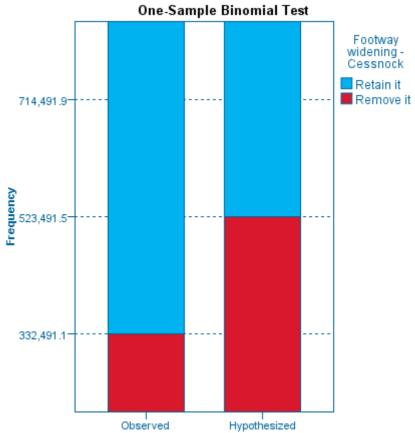
Asymptotic significances are displayed. The significance level is .050.

One-Sample Binomial Test Summary

| Total N | 2157 |
|--------------------------------|----------|
| Test Statistic | 1472.000 |
| Standard Error | 23.222 |
| Standardized Test Statistic | 16.924 |
| Asymptotic Sig.(2-sided test) | .000 |

Confidence Interval Summary

| | | | 95.0% Confid | ence Interval |
|---|--|----------|--------------|---------------|
| Confidence Interval Type | Parameter | Estimate | Lower | Upper |
| One-Sample Binomial Success Rate (Clopper-Pearson) | Probability(Footway widening - Cessnock=Retain it). | .682 | .662 | .702 |



Footway Widening, City Centre Bus Stops and Travel Hubs

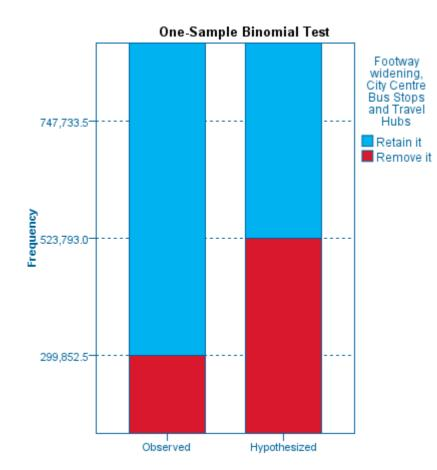
| Null Hypothesis | Test | Sig. | Decision |
|--|------------------------------------|------|-----------------------------------|
| 1 The categories defined by Footway widening, City Centre Bus Stops and Travel Hubs = Retain it and Remove it occur with probabilities .500 and .500. | One- Sample Binomial Test | .000 | Reject the null hypothesis. |



| Total N | 2760 |
|--------------------------------|----------|
| Test Statistic | 1970.000 |
| Standard Error | 26.268 |
| Standardized Test Statistic | 22.442 |
| Asymptotic Sig.(2-sided test) | .000 |

Confidence Interval Summary

| | | | 95.0% Confid | ence Interval |
|---|---|----------|--------------|---------------|
| Confidence Interval Type | Parameter | Estimate | Lower | Upper |
| One-Sample Binomial Success Rate (Clopper-Pearson) | Probability(Footway widening, City Centre Bus Stops and Travel Hubs=Retain it). | .714 | .697 | .731 |



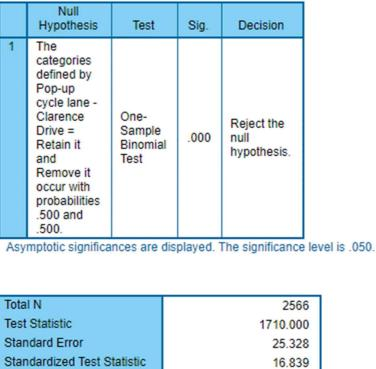
Pop-up Cycle Lane - Clarence Drive

| | Null Hypothesis | Test | Sig. | D |
|-----|---|------------------------------------|----------|----------------|
| 1 | The categories defined by Pop-up cycle lane - Clarence Drive = Retain it and Remove it occur with probabilities .500 and .500. | One- Sample Binomial Test | .000 | Re nu hy |
| Acv | mototic significa | neos aro dis | nlaved 1 | The g |

| Total N | |
|-------------------------------|--|
| Test Statistic | |
| Standard Error | |
| Standardized Test Statistic | |
| Asymptotic Sig.(2-sided test) | |

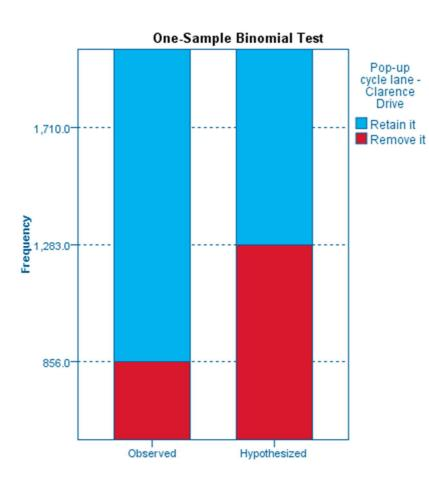
| Confidence Interval Type | Parameter |
|---|---|
| One-Sample Binomial Success Rate (Clopper-Pearson) | Probability(Pop-up cycle la Clarence Drive=Retain it). |





.000

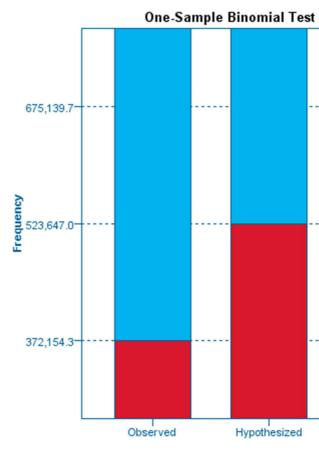
95.0% Confidence Interval Estimate Lower Upper lane -.666 .648 .685



| Total N |
|--------------------------------|
| Test Statistic |
| Standard Error |
| Standardized Test Statistic |
| Asymptotic Sig.(2-sided |

test)


| | | | 95.0% Confid | ence Interval |
|---|---|----------|--------------|---------------|
| Confidence Interval Type | Parameter | Estimate | Lower | Upper |
| One-Sample Binomial Success Rate (Clopper-Pearson) | Probability(Pop-up cycle lane - Cumbernauld Road=Retain it). | .645 | .625 | .664 |



Pop-up Cycle Lane - Cumbernauld Road

| | Null Hypothesis | Test | Sig. | Decision |
|---|--|------------------------------------|------|-----------------------------------|
| 1 | The categories defined by Pop-up cycle lane - Cumbernauld Road = Retain it and Remove it occur with probabilities .500 and .500. | One- Sample Binomial Test | .000 | Reject the null hypothesis. |





| | Pop-up cycle lane - Cumbernauld Road Retain it Remove it |
|-------------------|---|
| | |
| | |
| l Hypothesized | |

Neighbourhood Interventions- Dennistoun

| | Null Hypothesis | Test | Sig. | Decision |
|---|---|------------------------------------|------|-----------------------------------|
| 1 | The categories defined by Low Traffic Neighbourhood - Dennistoun = Retain it and Remove it occur with probabilities .500 and .500. | One- Sample Binomial Test | .000 | Reject the null hypothesis. |

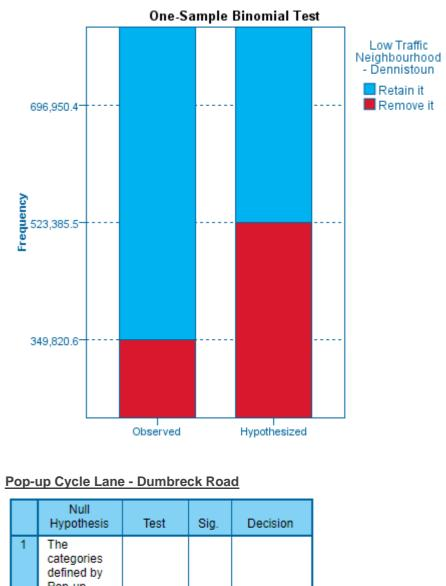
Asymptotic significances are displayed. The significance level is .050.

One-Sample Binomial Test Summary

| Total N | 1945 |
|--------------------------------|----------|
| Test Statistic | 1295.000 |
| Standard Error | 22.051 |
| Standardized Test Statistic | 14.602 |
| Asymptotic Sig.(2-sided test) | .000 |

Confidence Interval Summary

| | | | 95.0% Confidence Interval | |
|---|--|----------|---------------------------|-------|
| Confidence Interval Type | Parameter | Estimate | Lower | Upper |
| One-Sample Binomial Success Rate (Clopper-Pearson) | Probability(Low Traffic Neighbourhood - Dennistoun=Retain it). | .666 | .644 | .687 |



| | Null Hypothesis | Test | Sig. | De |
|---|--|------------------------------------|------|---------------------|
| 1 | The categories defined by Pop-up cycle lane - Dumbreck Road = Retain it and Remove it occur with probabilities .500 and .500. | One- Sample Binomial Test | .000 | Reje null hyp |

Asymptotic significances are displayed. The significance level is .050.

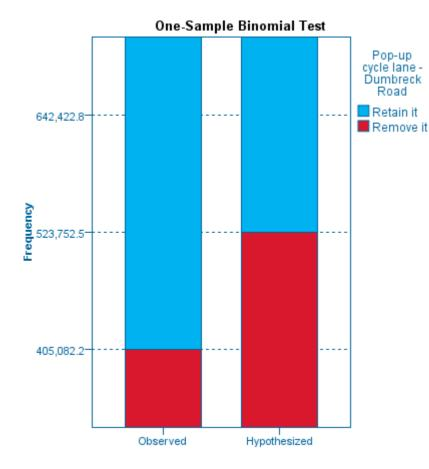


ject the pothesis.

| Total N | 2679 |
|--------------------------------|----------|
| Test Statistic | 1643.000 |
| Standard Error | 25.880 |
| Standardized Test Statistic | 11.708 |
| Asymptotic Sig.(2-sided test) | .000 |

Confidence Interval Summary

| 95.0% C | | 95.0% Confid | idence Interval | |
|---|--|--------------|-----------------|-------|
| Confidence Interval Type | Parameter | Estimate | Lower | Upper |
| One-Sample Binomial Success Rate (Clopper-Pearson) | Probability(Pop-up cycle lane - Dumbreck Road=Retain it). | .613 | .595 | .632 |



Footway Widening - Easterhouse

| | Null Hypothesis | Test | Sig. | D |
|---|--|------------------------------------|------|--------------------|
| 1 | The categories defined by Footway widening - Easterhouse = Retain it and Remove it occur with probabilities .500 and .500. | One- Sample Binomial Test | .000 | Rej null hyp |


Asymptotic significances are displayed. The significance level is .050.

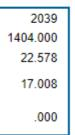
One-Sample Binomial Test Summary

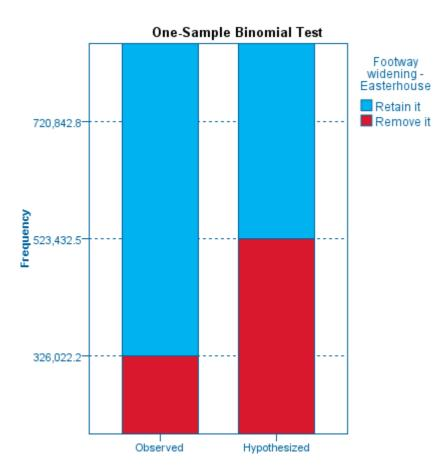
| Total N | |
|--------------------------------|--|
| Test Statistic | |
| Standard Error | |
| Standardized Test Statistic | |
| Asymptotic Sig.(2-sided test) | |

| | | | 95.0% Confidence Interval Lower Upper | |
|---|---|----------|--|-------|
| Confidence Interval Type | Parameter | Estimate | Lower | Upper |
| One-Sample Binomial Success Rate (Clopper-Pearson) | Probability(Footway widening - Easterhouse=Retain it). | .689 | .668 | .709 |







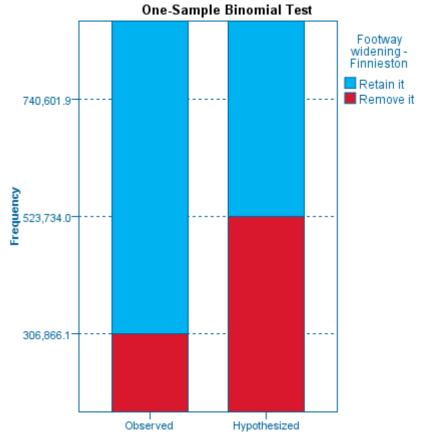


Total N Test Statistic Standard Error

Statistic Asymptotic Sig.(2-sided test)

Standardized Test

| | | 95.0% Confidence Interve | | ence Interval |
|---|--|--------------------------|-------|---------------|
| Confidence Interval Type | Parameter | Estimate | Lower | Upper |
| One-Sample Binomial Success Rate (Clopper-Pearson) | Probability(Footway widening - Finnieston=Retain it). | .707 | .689 | .724 |



Footway Widening - Finnieston

| | Null Hypothesis | Test | Sig. | Decision |
|---|---|------------------------------------|------|-----------------------------------|
| 1 | The categories defined by Footway widening - Finnieston = Retain it and Remove it occur with probabilities .500 and .500. | One- Sample Binomial Test | .000 | Reject the null hypothesis. |

Asymptotic significances are displayed. The significance level is .050.



One-Sample Binomial Test Summary

| 2642 |
|----------|
| 1868.000 |
| 25.700 |
| 21.264 |
| .000 |

Footway Widening and Road Closures - George Square

| | Null Hypothesis | Test | Sig. | Decision |
|---|--|------------------------------------|------|-----------------------------------|
| 1 | The categories defined by Footway widening and road closures George Square (inc Urban Greening) = Retain it and Remove it occur with probabilities .500 and .500. | One- Sample Binomial Test | .000 | Reject the null hypothesis. |

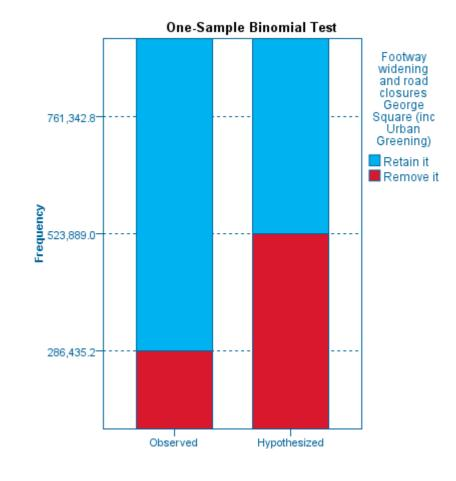
Asymptotic significances are displayed. The significance level is .050.

One-Sample Binomial Test Summary

| Total N | 2952 |
|--------------------------------|----------|
| Test Statistic | 2145.000 |
| Standard Error | 27.166 |
| Standardized Test Statistic | 24.608 |
| Asymptotic Sig.(2-sided test) | .000 |

Confidence Interval Summary


| | | | 95.0% Confidence Interval | |
|---|---|----------|---------------------------|-------|
| Confidence Interval Type | Parameter | Estimate | Lower | Upper |
| One-Sample Binomial Success Rate (Clopper-Pearson) | Probability(Footway widening and road closures George Square (inc Urban Greening)=Retain it). | .727 | .710 | .743 |



Pop-up Cycle Lane - Gorbals Street

| | Null Hypothesis | Test | Sig. | De |
|---|---|------------------------------------|------|--------------------|
| 1 | The categories defined by Pop-up cycle lane - Gorbals Street = Retain it and Remove it occur with probabilities .500 and .500. | One- Sample Binomial Test | .000 | Rej null hyp |

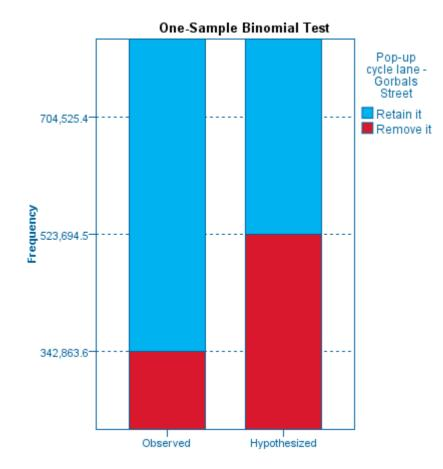




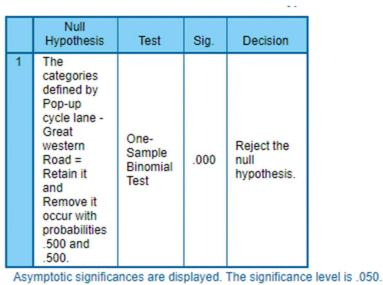
| Total N | 2563 |
|--------------------------------|----------|
| Test Statistic | 1724.000 |
| Standard Error | 25.313 |
| Standardized Test Statistic | 17.461 |
| Asymptotic Sig.(2-sided test) | .000 |

Confidence Interval Summary

| | | | 95.0% Confidence Interval | |
|---|---|----------|---------------------------|-------|
| Confidence Interval Type | Parameter | Estimate | Lower | Upper |
| One-Sample Binomial Success Rate (Clopper-Pearson) | Probability(Pop-up cycle lane - Gorbals Street=Retain it). | .673 | .654 | .691 |



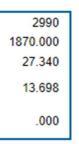
Pop-up Cycle Lane - Great Western Road

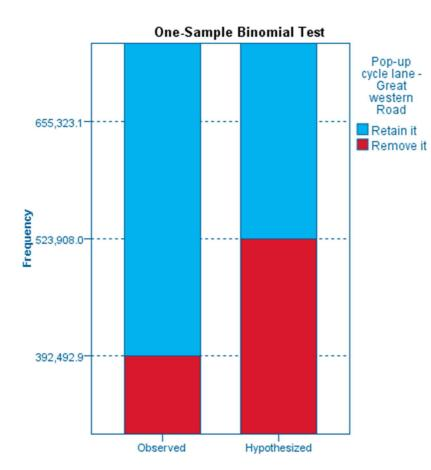


| Total N | |
|--------------------------------|--|
| Test Statistic | |
| Standard Error | |
| Standardized Test Statistic | |
| Asymptotic Sig.(2-sided test) | |

| | | | 95.0% Confid | ence Interval |
|---|---|----------|--------------|---------------|
| Confidence Interval Type | Parameter | Estimate | Lower | Upper |
| One-Sample Binomial Success Rate (Clopper-Pearson) | Probability(Pop-up cycle lane - Great western Road=Retain it). | .625 | .608 | .643 |



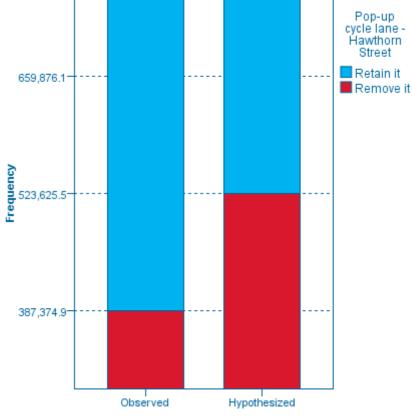




| Total N | |
|--------------------------------|--|
| Test Statistic | |
| Standard Error | |
| Standardized Test Statistic | |
| Asymptotic Sig.(2-sided test) | |

Confidence Interval Summary

| | | | 95.0% Confid | ence Interval |
|---|--|----------|--------------|---------------|
| Confidence Interval Type | Parameter | Estimate | Lower | Upper |
| One-Sample Binomial Success Rate (Clopper-Pearson) | Probability(Pop-up cycle lane - Hawthorn Street=Retain it). | .630 | .611 | .649 |




Pop-up Cycle Lane - Hawthorn Street

| | Null Hypothesis | Test | Sig. | Decision |
|---|--|------------------------------------|------|-----------------------------------|
| 1 | The categories defined by Pop-up cycle lane - Hawthorn Street = Retain it and Remove it occur with probabilities .500 and .500. | One- Sample Binomial Test | .000 | Reject the null hypothesis. |

Asymptotic significances are displayed. The significance level is .050.





One-Sample Binomial Test

Pop-up Cycle Lane - Howard Street

| | Null Hypothesis | Test | Sig. | Decision |
|---|--|------------------------------------|------|-----------------------------------|
| 1 | The categories defined by Pop-up cycle lane - Howard Street = Retain it and Remove it occur with probabilities .500 and .500. | One- Sample Binomial Test | .000 | Reject the null hypothesis. |

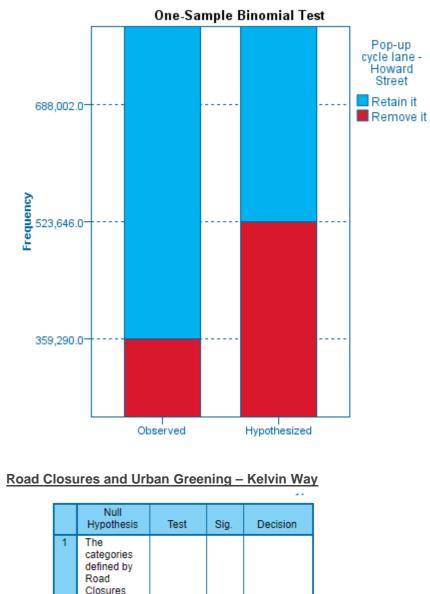
Asymptotic significances are displayed. The significance level is .050.

One-Sample Binomial Test Summary

| Total N | 2466 |
|--------------------------------|----------|
| Test Statistic | 1620.000 |
| Standard Error | 24.829 |
| Standardized Test Statistic | 15.566 |
| Asymptotic Sig.(2-sided test) | .000 |

Confidence Interval Summary

| | | | 95.0% Confidence Interval | |
|---|--|----------|---------------------------|-------|
| Confidence Interval Type | Parameter | Estimate | Lower | Upper |
| One-Sample Binomial Success Rate (Clopper-Pearson) | Probability(Pop-up cycle lane - Howard Street=Retain it). | .657 | .638 | .676 |



| | Null Hypothesis | Test | Sig. | |
|---|--|------------------------------------|------|-----|
| 1 | The categories defined by Road Closures and urban greening - Kelvinway = Retain it and Remove it occur with probabilities .500 and .500. | One- Sample Binomial Test | .000 | Rnh |

Asymptotic significances are displayed. The significance level is .050.

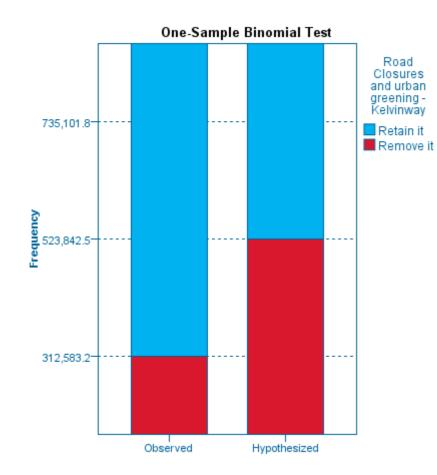


Reject the null hypothesis.

| Total N | 2859 |
|--------------------------------|----------|
| Test Statistic | 2006.000 |
| Standard Error | 26.735 |
| Standardized Test Statistic | 21.545 |
| Asymptotic Sig.(2-sided test) | .000 |

Confidence Interval Summary

| | | | 95.0% Confidence Interval | |
|---|--|----------|---------------------------|-------|
| Confidence Interval Type | Parameter | Estimate | Lower | Upper |
| One-Sample Binomial Success Rate (Clopper-Pearson) | Probability(Road Closures and urban greening - Kelvinway=Retain it). | .702 | .684 | .718 |



London Road

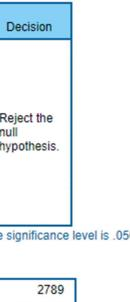
| | Null Hypothesis | Test | Sig. | 1 |
|-----|--|------------------------------------|---------|-------------|
| 1 | The categories defined by Pop-up cycle lane - Riverside (Broomielaw) = Retain it and Remove it occur with probabilities .500 and .500. | One- Sample Binomial Test | .000 | Rinnu hy |
| Acv | mototic significan | ces are disn | laved T | ho |

Asymptotic significances are displayed. The significance level is .050.

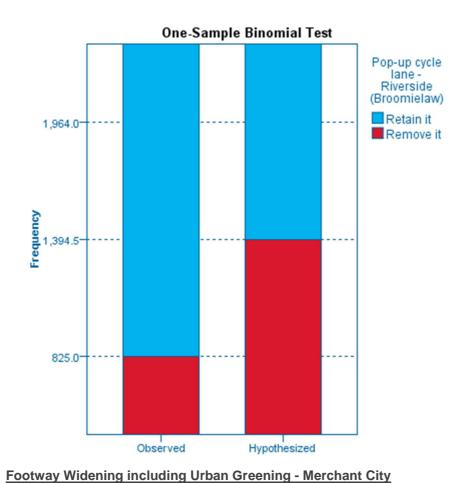
| Total N | |
|--------------------------------|--|
| Test Statistic | |
| Standard Error | |
| Standardized Test Statistic | |
| Asymptotic Sig.(2-sided test) | |

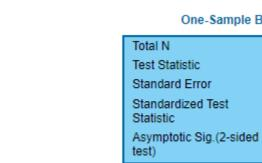
| | | | 95.0% Confid | ence Interval |
|---|--|----------|--------------|---------------|
| Confidence Interval Type | Parameter | Estimate | Lower | Upper |
| One-Sample Binomial Success Rate (Clopper-Pearson) | Probability(Pop-up cycle lane - Riverside (Broomielaw)=Retain it). | .704 | .687 | .721 |





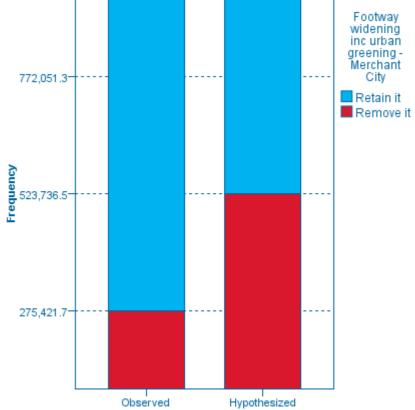
2789 1964.000 26.405 21.549 .000





| | | | 95.0% Confidence Interval | |
|---|---|----------|---------------------------|-------|
| Confidence Interval Type | Parameter | Estimate | Lower | Upper |
| One-Sample Binomial Success Rate (Clopper-Pearson) | Probability(Footway widening inc urban greening - Merchant City=Retain it). | .737 | .720 | .754 |

One-Sample Binomial Test



| Null Hypothesis | Test | Sig. | Decision |
|--|------------------------------------|------|-----------------------------------|
| 1 The categories defined by Footway widening inc urban greening - Merchant City = Retain it and Remove it occur with probabilities .500 and .500. | One- Sample Binomial Test | .000 | Reject the null hypothesis. |

Asymptotic significances are displayed. The significance level is .050.



One-Sample Binomial Test Summary

| 2647 |
|----------|
| 1951.000 |
| 25.725 |
| 24.374 |
| .000 |

Footway Widening - Parkhead

| | Null Hypothesis | Test | Sig. | Decision |
|---|---|------------------------------------|------|-----------------------------------|
| 1 | The categories defined by Footway widening - Parkhead = Retain it and Remove it occur with probabilities .500 and .500. | One- Sample Binomial Test | .000 | Reject the null hypothesis. |

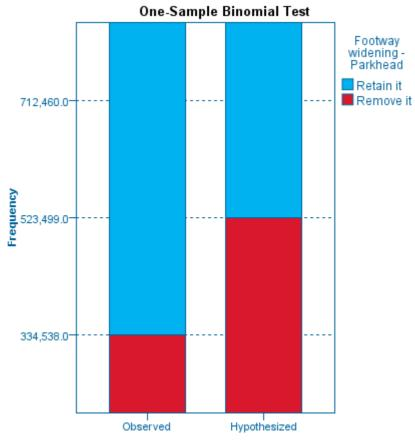
Asymptotic significances are displayed. The significance level is .050.

One-Sample Binomial Test Summary

| Total N | 2172 |
|--------------------------------|----------|
| Test Statistic | 1478.000 |
| Standard Error | 23.302 |
| Standardized Test Statistic | 16.801 |
| Asymptotic Sig.(2-sided test) | .000 |

Confidence Interval Summary


| | | | 95.0% Confidence Interval | |
|---|--|----------|---------------------------|-------|
| Confidence Interval Type | Parameter | Estimate | Lower | Upper |
| One-Sample Binomial Success Rate (Clopper-Pearson) | Probability(Footway widening - Parkhead=Retain it). | .680 | .660 | .700 |



Footway Widening - Partick

| | Null Hypothesis | Test | Sig. | De |
|---|--|------------------------------------|------|----------------------|
| 1 | The categories defined by Footway widening - Partick = Retain it and Remove it occur with probabilities .500 and .500. | One- Sample Binomial Test | .000 | Reje null hype |

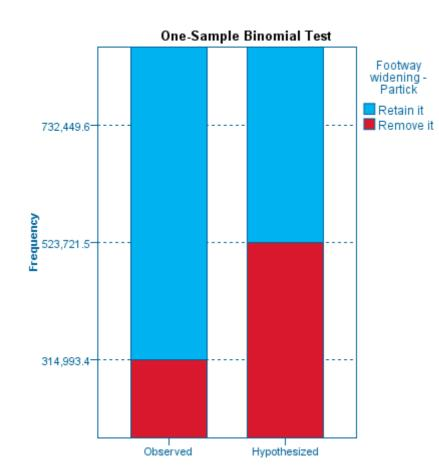




| Total N | 2617 |
|--------------------------------|----------|
| Test Statistic | 1830.000 |
| Standard Error | 25.578 |
| Standardized Test Statistic | 20.369 |
| Asymptotic Sig.(2-sided test) | .000 |

Confidence Interval Summary

| | | | 95.0% Confidence Interva | |
|---|---|----------|--------------------------|-------|
| Confidence Interval Type | Parameter | Estimate | Lower | Upper |
| One-Sample Binomial Success Rate (Clopper-Pearson) | Probability(Footway widening - Partick=Retain it). | .699 | .681 | .717 |



Neighbourhood Interventions - Pollokshields East

| | Null Hypothesis | Test | Sig. |
|---|---|------------------------------------|------|
| 1 | The categories defined by Low Traffic Neighbourhood - Pollokshields East = Retain it and Remove it occur with probabilities .500 and .500. | One- Sample Binomial Test | .000 |

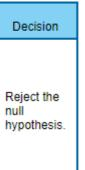
Asymptotic significances are displayed. The significance level is .050.

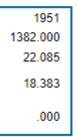
One-Sample Binomial Test Summary

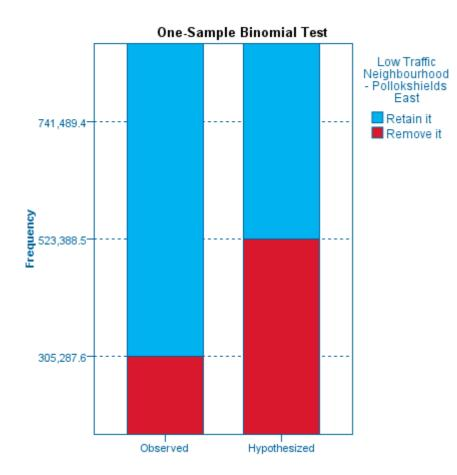
| Total N | |
|--------------------------------|--|
| Test Statistic | |
| Standard Error | |
| Standardized Test Statistic | |
| Asymptotic Sig.(2-sided test) | |

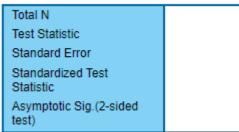
| | | | 95.0% Confidence Interval | |
|---|--|----------|---------------------------|-------|
| Confidence Interval Type | Parameter | Estimate | Lower | Upper |
| One-Sample Binomial Success Rate (Clopper-Pearson) | Probability(Low Traffic Neighbourhood - Pollokshields East=Retain it). | .708 | .688 | .728 |





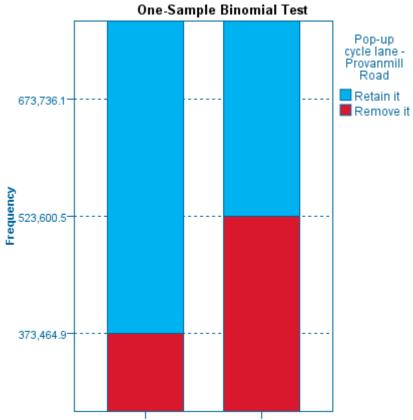






Confidence Interval Summary

| | | | | | 95.0% Confidence Interval | |
|---|--|----------|-------|-------|---------------------------|--|
| Confidence Interval Type | Parameter | Estimate | Lower | Upper | | |
| One-Sample Binomial Success Rate (Clopper-Pearson) | Probability(Pop-up cycle lane - Provanmill Road=Retain it). | .643 | .624 | .663 | | |



Observed

Pop-up Cycle Lane - Provanmill Road

| | Null Hypothesis | Test | Sig. | Decision |
|---|--|------------------------------------|------|-----------------------------------|
| 1 | The categories defined by Pop-up cycle lane - Provanmill Road = Retain it and Remove it occur with probabilities .500 and .500. | One- Sample Binomial Test | .000 | Reject the null hypothesis. |

Asymptotic significances are displayed. The significance level is .050.



| 2375 |
|----------|
| 1528.000 |
| 24.367 |
| 13.953 |
| .000 |

Hypothesized

Pop-up Cycle Lane - Riverside (Broomielaw)

| | | | | Hypot | hesis Test Summary |
|---|--|------------------------------------|------|-----------------------------------|--------------------|
| | Null Hypothesis | Test | Sig. | Decision | |
| 1 | The categories defined by Pop-up cycle lane - Riverside (Broomielaw) = Retain It and Remove it occur with probabilities .500 and .500. | One- Sample Binomial Test | .000 | Reject the null hypothesis. | |

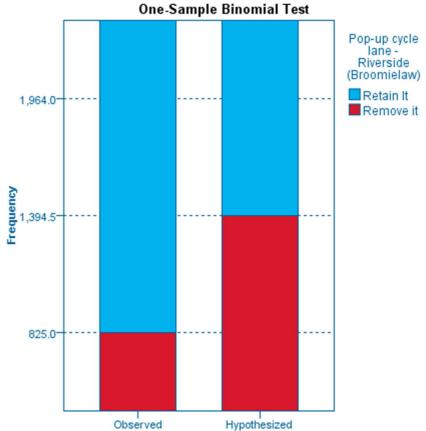
Asymptotic significances are displayed. The significance level is .050.

One-Sample Binomial Test Summary

| Total N | 2789 |
|--------------------------------|----------|
| Test Statistic | 1964.000 |
| Standard Error | 26.405 |
| Standardized Test Statistic | 21.549 |
| Asymptotic Sig.(2-sided test) | .000 |

Confidence Interval Summary

| | | | 95.0% Confid | ence Interval |
|---|--|----------|--------------|---------------|
| Confidence Interval Type | Parameter | Estimate | Lower | Upper |
| One-Sample Binomial Success Rate (Clopper-Pearson) | Probability(Pop-up cycle lane - Riverside (Broomielaw)=Retain It). | .704 | .687 | .721 |



Pop-up Cycle Lane - Royston Road

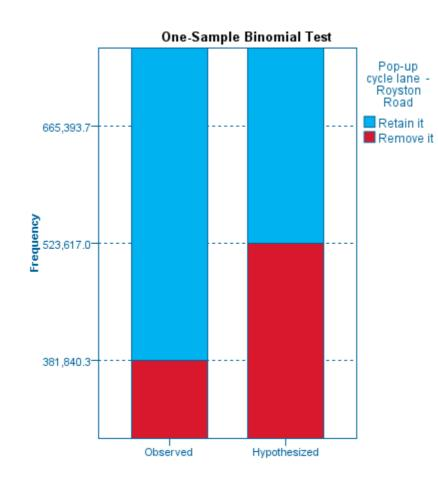
| | Null Hypothesis | Test | Sig. | Decision |
|-----|---|------------------------------------|--------|-----------------------------------|
| 1 | The categories defined by Pop-up cycle lane - Royston Road = Retain it and Remove it occur with probabilities .500 and .500. | One- Sample Binomial Test | .000 | Reject the null hypothesis. |
| Asv | mototic significa | nces are dis | played | The significanc |



| Total N | 2408 |
|--------------------------------|----------|
| Test Statistic | 1530.000 |
| Standard Error | 24.536 |
| Standardized Test Statistic | 13.266 |
| Asymptotic Sig.(2-sided test) | .000 |

Confidence Interval Summary

| | | | 95.0% Confid | ence Interval |
|---|---|----------|--------------|---------------|
| Confidence Interval Type | Parameter | Estimate | Lower | Upper |
| One-Sample Binomial Success Rate (Clopper-Pearson) | Probability(Pop-up cycle lane - Royston Road=Retain it). | .635 | .616 | .655 |



Neighbourhood Interventions – Shawlands (Waverley Park)


| | Null Hypothesis | Test | Sig. | |
|---|--|------------------------------------|------|----|
| 1 | The categories defined by Low Traffic Neighbourhood - Shawlands = Retain it and Remove it occur with probabilities .500 and .500. | One- Sample Binomial Test | .000 | Fn |


Asymptotic significances are displayed. The significance level is .050.

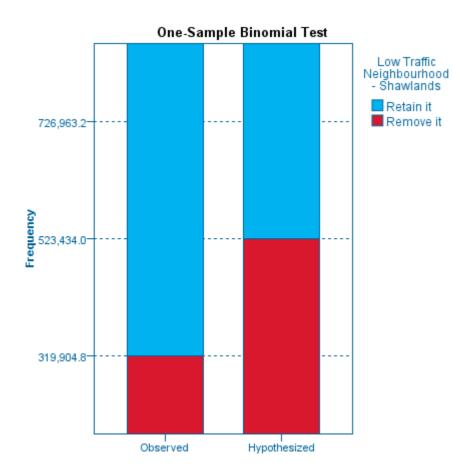
One-Sample Binomial Test Summary

| | | | | 95.0% Confid | ence Interval |
|----------------------------|---------------------------------|---|----------|--------------|---------------|
| Confider | nce Interval Type | Parameter | Estimate | Lower | Upper |
| One-Sample Rate (Cloppe | Binomial Success er-Pearson) | Probability(Low Traffic Neighbourhood - Shawlands=Retain it). | .694 | .674 | .714 |







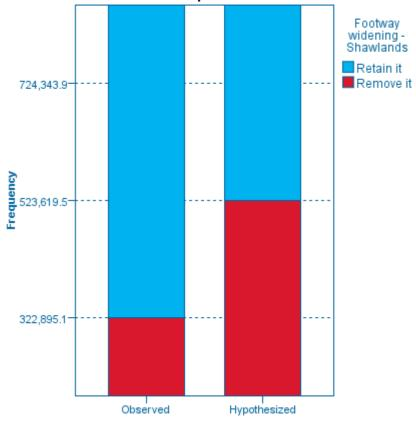


| Total N | 2413 |
|--------------------------------|----------|
| Test Statistic | 1669.000 |
| Standard Error | 24.561 |
| Standardized Test Statistic | 18.810 |
| Asymptotic Sig.(2-sided test) | .000 |

Confidence Interval Summary

| | | | 95.0% Confid | ence Interval |
|---|---|----------|--------------|---------------|
| Confidence Interval Type | Parameter | Estimate | Lower | Upper |
| One-Sample Binomial Success Rate (Clopper-Pearson) | Probability(Footway widening - Shawlands=Retain it). | .692 | .673 | .710 |





Footway Widening - Shawlands

| | Null Hypothesis | Test | Sig. | Decision | |
|---|--|------------------------------------|------|-----------------------------------|--|
| 1 | The categories defined by Footway widening - Shawlands = Retain it and Remove it occur with probabilities .500 and .500. | One- Sample Binomial Test | .000 | Reject the null hypothesis. | |

Asymptotic significances are displayed. The significance level is .050.

Glasgow City Council - Spaces for People, Project Review & Assessment Report 203647-SWE-ATT-S7-R-D-0001 Rev.: [3], 21/07/2021



Footway Widening - Tollcross

| | Null Hypothesis | Test | Sig. | Decision |
|---|--|------------------------------------|------|-----------------------------------|
| 1 | The categories defined by Footway widening - Tollcross = Retain it and Remove it occur with probabilities .500 and .500. | One- Sample Binomial Test | .000 | Reject the null hypothesis. |

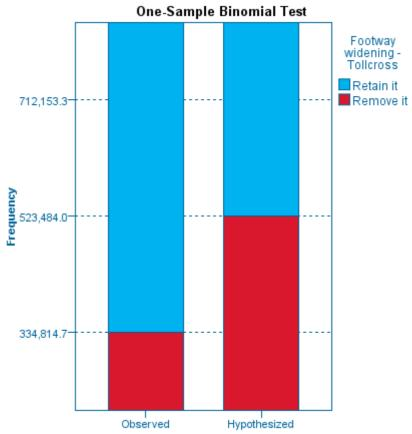
Asymptotic significances are displayed. The significance level is .050.

One-Sample Binomial Test Summary

| Total N | 2142 |
|--------------------------------|----------|
| Test Statistic | 1457.000 |
| Standard Error | 23.141 |
| Standardized Test Statistic | 16.659 |
| Asymptotic Sig.(2-sided test) | .000 |

Confidence Interval Summary


| | | | 95.0% Confid | ence Interval |
|---|---|----------|--------------|---------------|
| Confidence Interval Type | Parameter | Estimate | Lower | Upper |
| One-Sample Binomial Success Rate (Clopper-Pearson) | Probability(Footway widening - Tollcross=Retain it). | .680 | .660 | .700 |



Pop-up Cycle Lane – Wallacewell Road

| | Null Hypothesis | Test | Sig |
|---|---|------------------------------------|-----|
| 1 | The categories defined by Pop-up cycle lane - Wallacewell Road = Retain it and Remove it occur with probabilities .500 and .500. | One- Sample Binomial Test | .00 |
| | | | |





| Total N | 2310 |
|--------------------------------|----------|
| Test Statistic | 1511.000 |
| Standard Error | 24.031 |
| Standardized Test Statistic | 14.793 |
| Asymptotic Sig.(2-sided test) | .000 |

Confidence Interval Summary

| | | | 95.0% Confid | ence Interval |
|---|---|----------|--------------|---------------|
| Confidence Interval Type | Parameter | Estimate | Lower | Upper |
| One-Sample Binomial Success Rate (Clopper-Pearson) | Probability(Pop-up cycle lane - Wallacewell Road=Retain it). | .654 | .634 | .674 |

One-Sample Binomial Test Pop-up cycle Iane -Wallacewell Road 🗖 Retain it 684,944.8 Remove it 523,568.0-- - - -- - -362,191.2-Hypothesized Observed

Pop-up Cycle Lane – London Road

| | Null Hypothesis | Test | Sig. | De |
|---|--|------------------------------------|------|----------------------|
| 1 | The categories defined by Pop-up cycle lane - London Road = Retain it and Remove it occur with probabilities .500 and .500. | One- Sample Binomial Test | .000 | Reje null hype |


Asymptotic significances are displayed. The significance level is .050.

One-Sample Binomial Test Summary

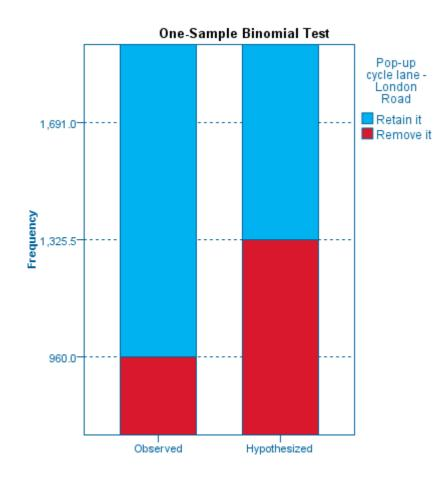
| Total N | |
|--------------------------------|--|
| Test Statistic | |
| Standard Error | |
| Standardized Test Statistic | |
| Asymptotic Sig.(2-sided test) | |

| | | | 95.0% Confid | ence Interval |
|---|--|----------|--------------|---------------|
| Confidence Interval Type | Parameter | Estimate | Lower | Upper |
| One-Sample Binomial Success Rate (Clopper-Pearson) | Probability(Pop-up cycle lane - London Road=Retain it). | .638 | .619 | .656 |





| 2651 |
|----------|
| 1691.000 |
| 25.744 |
| 14.178 |
| .000 |





| Spaces for People Cycling Measure | June 2021 7-Day Cycle Count Totals |
|--------------------------------------|---------------------------------------|
| Braidcraft Road | 384 |
| Cambridge Street | 2,824 |
| Royston Road | 347 |
| Wallacewell Road | 369 |
| Brockburn Road | 370 |

Due to emergency Scottish Power works impacting the measures implemented on Howard Street it was not possible to gather accurate cycle count data for this location.

